

24

Curb Grades
of 6th St.

G24

398

TRANSIT

MICROFILMED

Table showing the difference of latitude and departure in running 80 chains at any course from 1 to 60 minutes.

MINUTES	LKS.	MINUTES	LKS.	MINUTES	LKS.
1	2 1/3	21	49	41	95 2/3
2	4 2/3	22	51 1/3	42	98
3	7	23	53 2/3	43	100 1/3
4	9 1/3	24	56	44	102 2/3
5	11 2/3	25	58 1/3	45	105
6	14	26	60 2/3	46	107 1/3
7	16 1/3	27	63	47	109 2/3
8	18 2/3	28	65 1/3	48	112
9	21	29	67 2/3	49	114 1/3
10	23 1/3	30	70	50	116 2/3
11	25 2/3	31	72 1/3	51	119
12	28	32	74 2/3	52	121 1/3
13	30 1/3	33	77	53	123 2/3
14	32 2/3	34	79 1/3	54	126
15	35	35	81 2/3	55	128 1/3
16	37 1/3	36	84	56	130 2/3
17	39 2/3	37	86 1/3	57	133
18	42	38	88 2/3	58	135 1/3
19	44 1/3	39	91	59	137 2/3
20	46 2/3	40	93 1/3	60	140

Return to City Engineers Office
City Hall, San Diego, Cal.
TABLE FOR RUNNING ON SLOPES.

In the following table the first column shows the angle, the second the number of links to be added to a chain on the slopes, to make one chain, horizontal measurement.

Angle	COR. IN LINKS	Angle	COR. IN LINKS	Angle	COR. IN LINKS	Angle	COR. IN LINKS
0		0		0		0	
4	0.24	11	1.88	18	5.14	25	10.54
5	0.38	12	2.24	19	5.76	26	11.26
6	0.55	13	2.63	20	6.42	27	12.24
7	0.76	14	3.06	21	7.11	28	13.37
8	0.98	15	3.53	22	7.85	29	14.34
9	1.24	16	4.02	23	8.64	30	15.47
10	1.55	17	4.56	24	9.47	35	22.07

Return to City Engineers Office
City Hall, San Diego, Cal.

12/ } Hutchison
 1/11 } Torrance
 1/14 } Evans

POSTED

2

cut grades for lot 11 Block 16
 Middletown.

Mary Edwards (owner)
 Joe Kelly (contractor)

Permit #1935

2325			
<u>344</u>	2242	5125	2183
26.69 H/L	4.27	5.74	4.86
	<u>59</u>		
	486		

✓ Staked

336		
<u>2325</u>	2242	2183
26.61 H/L	4.19	4.78

Chk Hutchison 7/16/05
 Evans

Graded

Certificate No. 1939

Ash

Arctic

India

1	12	23.00
2	11	22.42
3	10	21.83
4	9	21.25
5	8	20.67
6	7	20.08
		19.50

A

10/1/04 { Hutchison
 7/1/04 { Trimmey
 1/04 { Evans

POSTED

cut grades for lot 12 Block 31

Middletown

Chas. Schill (owner)
 Brown & Winther (contractor)
 Permit # 1927

5026	4625	4712	4800	4766
267	666	579	491	524
5291	89	421	525	

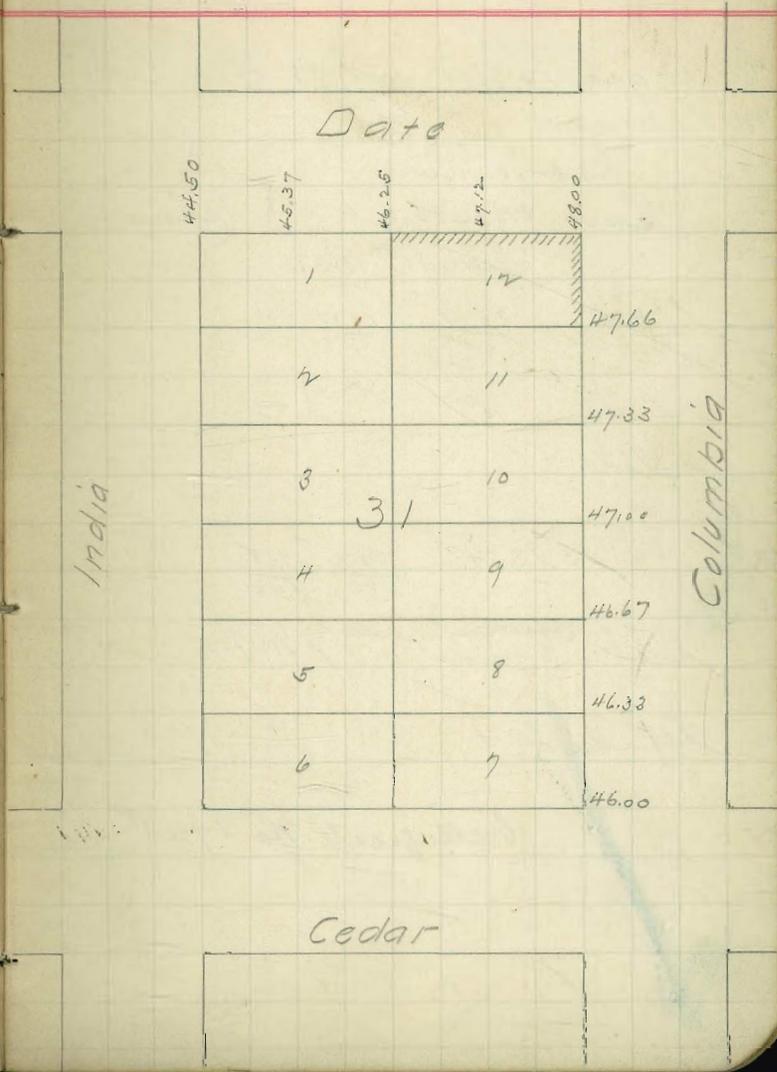
4 Stakes

5026	4625	4800	4766
302	701	526	560
5326			

Chk Hutchison 7/16/05
 Evans

Grade ✓

Certificates Nos 1940-1941



12/ } Hutchison
 11/ } Evans
 10/ }

POSTED

4

cut grades for lot 11 Block 7
 Middleton.

Geo. Johnson (owner)
 Brown & Minthie (contractor)
 Permit # 1931.

19.01	18.58	18.17
4.75	5.18	5.59
23.76	5.42	
	5.07	
	4.2	
	6.01	

1 Stake

23.03 H.I. 18.17 18.58
 4.86 4.45

Chk Hutchison & Evans 1/16/05

Graded

Certificate No 1942

Arctic

A

1	12	19.00
2	"	18.58
3	10	18.17
4	7	17.75
5	8	17.33
6	7	16.92
		16.50

India

B

12/ Hutchinson
 1/10/4 Tompkins
 Evans

POSTED

5

Curb grades for lot 1 Block 26
 Middletown.

W. G. Penschaw (owner)
 Brown & Winters (contractors)

Permit #1929


38.97		
3.09	37.00	36.25
42.06 11.11	5.96	5.81

1 Stk.

38.97	41.8	41.8
2.83	37	36.25
6 41.80	4.8	5.55

Plk 1/6 { Davis
 65 { Schmidt

Certificate No. 1943



Cedar

37.00		
36.25	1	12
	2	11
35.50		
	3	10
34.75	26	
	4	9
34.00		
	5	8
33.25		
	6	7
32.50		

India

Columbia

Beech

Curb grades for North 30 ft. lot B.
Block 55. New San Diego.

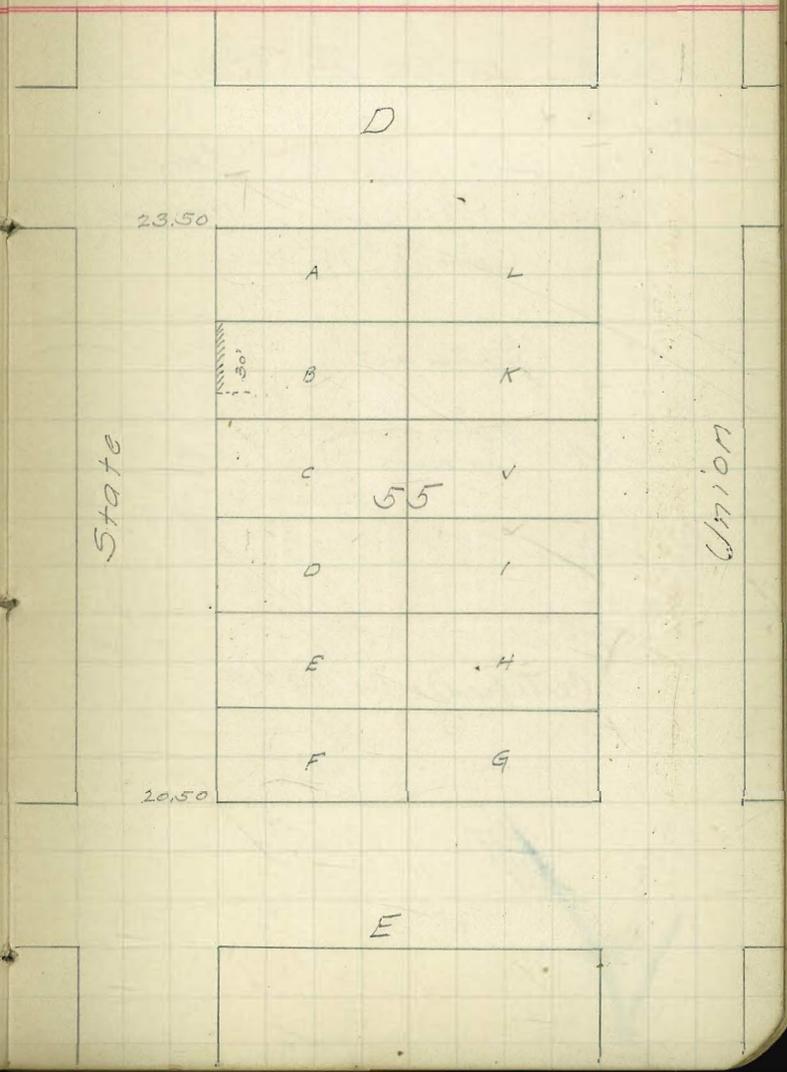
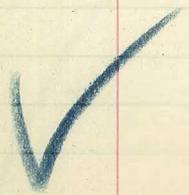
John W. Henson, (owner)
Brown & Wintner (contractor)
Permit #1923

"Grades set"

Chk. Stutchison / 11/6/05
Evans

Graded

Certificate No. 1944



POSTED

12

cutgrade for lot P Block 255
Hartms add.

M.B. Anderson, (owner)
Brown & Winthe (contractor)
Permit # 1922

"Grades set"

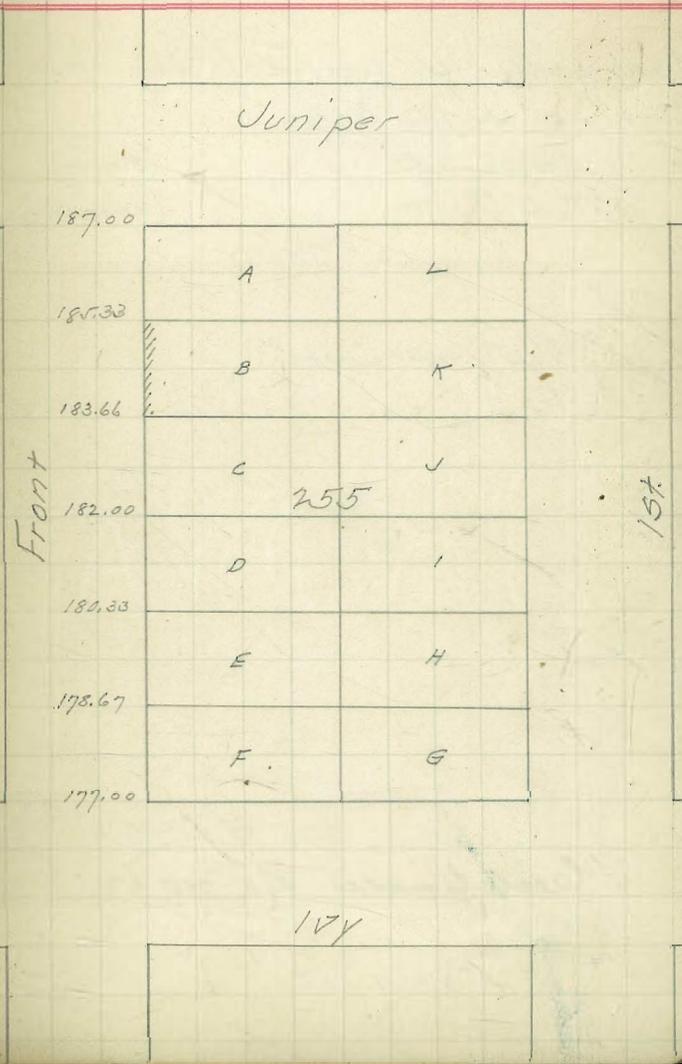
Chk Hutchison 7 1/2
Evans 23/2

Graded

Certificate No 1945



Juniper



Curb grade for west 50ft. lot 4.
Block 230 Westms add.

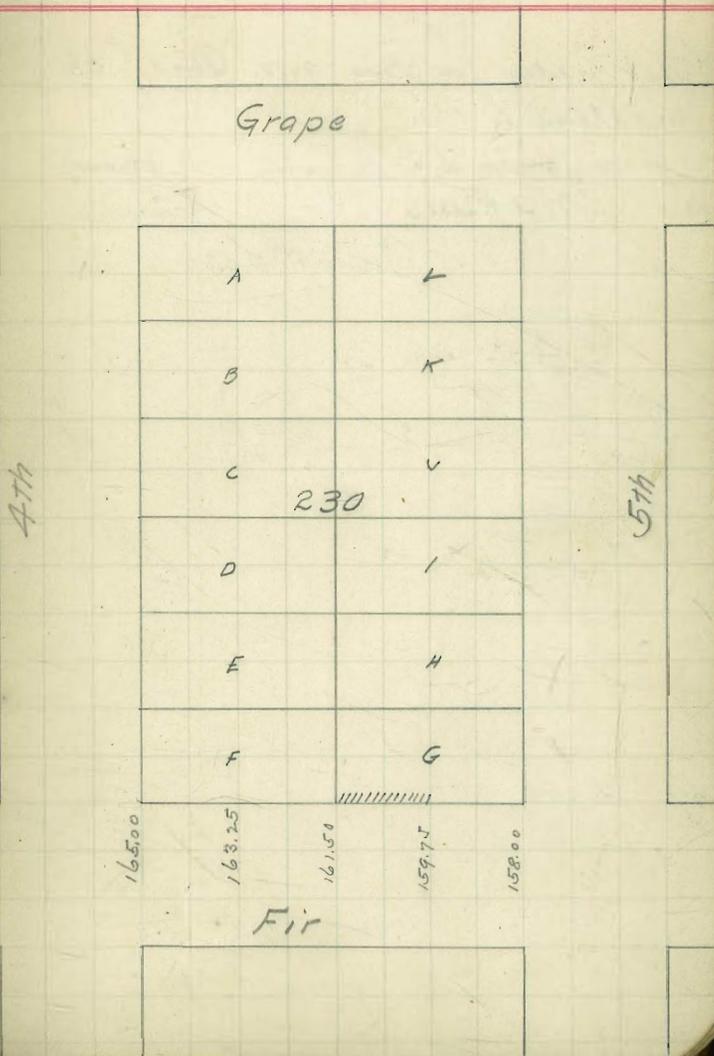
Smith agt. (owner)
M. O' Rielly (contractor)

Permit #2091

"Between Cuts"

Checked by Childs & Gunn, C.K.

Certificate No 2062



* 1020

Curb grades for lots 9-10 Block 66
Middletown

Mrs. Jennie S. Clugston (owner)
M. Orrells (contractor)

Permit # 2090

1/16/15
Middletown
Main
Block 66

64.79						
1.48						
66.27	44.1	3.4	4.1	4.8	5.8	6.7
11.64		46.6	46.9	46.2	45.2	44.3
77.91						
54.63		2.2	8.1		42.89	
0.57		43.8	42.9		8.1	
55.20	44.1				51.00	
7		8.9	6.9	6.1	5.2	
48.20				44.7	45.8	
2.80						
51.00	44.1	2.5		45	35	
				46.5		
		1.6			3.8	
		49.4		44	47.2	

Arctic

Kalmia

		42.1	42.00	44.00
1		42.1		44.1
		42.7	44.00	44.9
2				
		43.8	46.00	45.8
3		10		
	66	44.3	48.00	46.5
4		9		
		45.2	47.66	47.1
5		8		
		46.2	47.33	48.0
6		7		
		46.9	47.00	45.0

India

Juniper

				46.7

1/14 Hatch
 Rennie
 105 W. Lombard
 3310

POSTED

Quit grades for lots 11-12 Block 18
 Middletown.

Edmund Mayer (owner)

Geo. Kelly (contractor)

Permit # 2076

BDC 3043 SW India & Beech

533	3050	2942	28.33
35.76	5.26	6.34	7.43

3 Stakes

Mar. 15 1905

Checked by Childs & Quinn
 W.K.

Certificate No 2234
 2075

Beech

ARCTIC

	12	30.50
	"	29.42
	"	28.33
3	10	
18		27.25
4	9	26.17
5	8	25.08
6	7	24.00

INDIA

ASH

POSTED

Curb grades for lot L Block 43
New San Diego

J. J. Over (owner)
(contractor)
Permit #1942

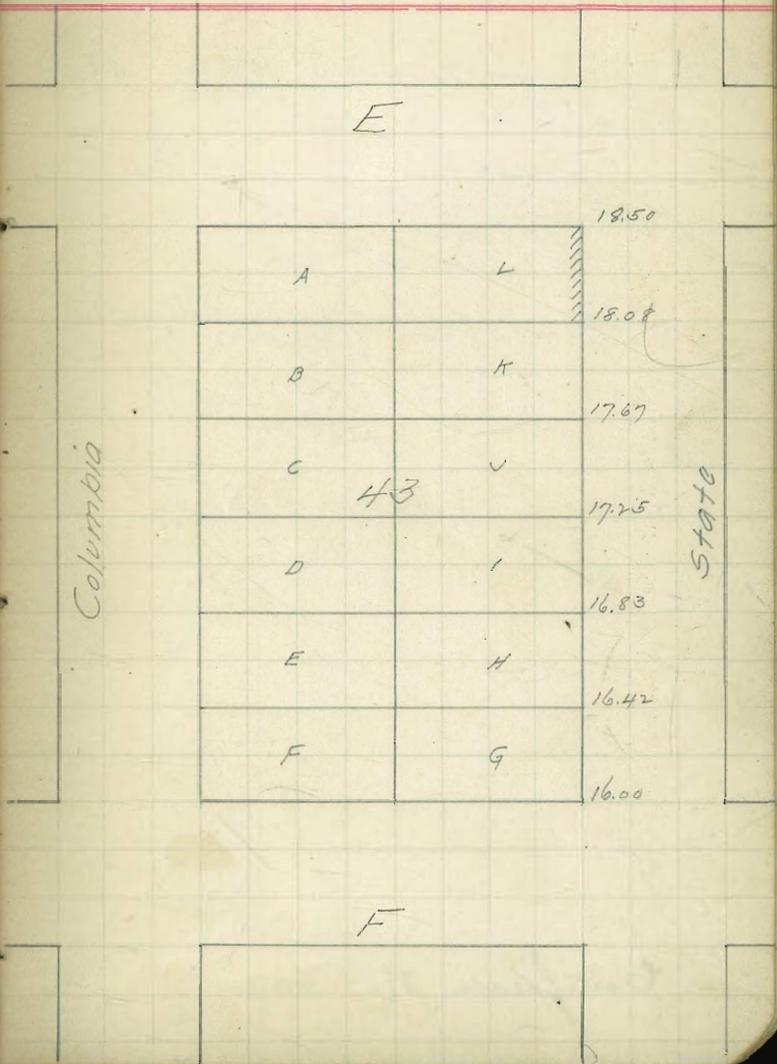
(Ret curbs) Hutchison 13
7 + E 7/14

23.07	4.34	18.08
0.77	1.870	4.76
22.84		

Mar. 15. 1905

Checked by Childs & Gunn.
O.K.

Certificate No 2330



1/4 } Hutchison
 1/6 } Torrance
 1/4 } Evans

POSTED

Curbgrade for lots 7-8 Block 45
 Middletown.

Field (owner)
 J. J. Over (Contractor)
 Permit # 1943

95.45	90.00	77.64	90.25
0.78	6.20	11.26	49.00
96.23		90.90	
		0.77	
		90.13	90.50
		90.22	4.65
		90.15	

2 Stakes

Checked by Lehilds + Gunn,
 O. K.

Certificate No 2331

Grape

STATE

UNION

1	12	91.50
2	11	91.25
3	10	91.00
4	9	90.75
5	8	90.50
6	7	90.25
		90.00

Fir

1/2 Hutchison
 1/2 Torrance
 1/4 Evans

1
 curb grades for lot 13 Block 39
 Middletown

Mellie E. Hill (owner)
 Brown & Muirhead (contractor)
 Permit #1928

5-1.96 7.11 4.576 4.475 4.262
 6.8 7.21 9.31
 5.17

V Stakes 4.921 7.11 4.368 4.0000 6.915
 2473 37312
 91.4 1895 6880
 915
 120 6920 46.5
 2473 1895 1.25
 22257 12455 45.22
 225166 1276420

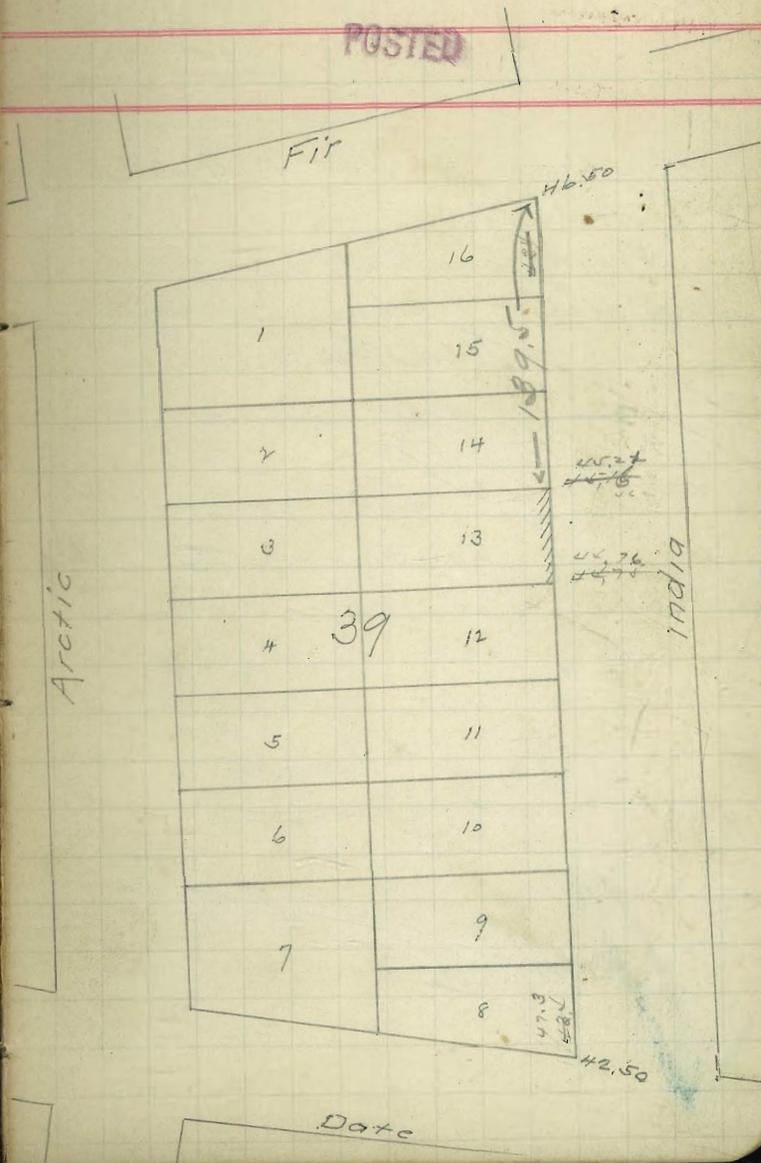
4262
 776
 50,397.41
 4476 4521
 5.62 5.17

Chs Hutchison & 1/16/05
 Evans

Graded

Certificate No. 1946

POSTED



12/ } Hutchison
 11/ } Torrance
 10/ } Evans

POSTED

Cont. grades for lot 1 Block
 38 Middletown.

Thompson Estate (owners)
 Brown & Winthers (contractor)

Permit #1930

42.62
 6.91
 49.53 H.I. 44.97 44.50 2.40
 4.56 5.03
 3.22
 46.26 48.93 28.50 2.83
 5.70 3.93 3.46 .87
 51.96 H.I.
 49.21 H.I. 47.63 48.07
 1.58 1.24

1 Stake

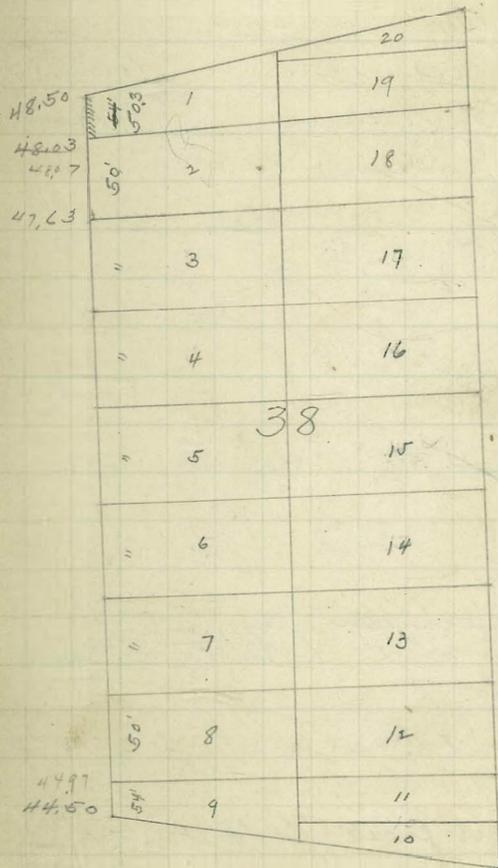
49.17 53.30 53.30
 4.13 48.50 48.07
 53.30 4.80 5.23

CHK 1/2 } Davis
 65 } Schmidt
 O.K.

Certificate No. 1947

India

Colombia



Date

12/ } Hutchison
 15/ } Torrance
 16/ } Evans

POSTED

15

University

Unit grades for lots 16-17 Block 2
 nuts addition.

Arnold (owner)
 J. P. Christensen (contractor)

Permit No. 1939

28910					
<u>321</u>	28900	8821	8942	8687	
29231	<u>331</u>	410	489	424	
	410	8663	22		
	<u>8529</u>	468	8608	50	8440
	702	623	25		781

6 Stakes

28485					
<u>620</u>	8440	8608	8663	8687	
29105	<u>654</u>	477	442	418	
	8900				
	205				

Chk Hutchison } 12/23/05 Graded
 Evans }

Note, 7' of old work on Lot 17.

Certificate No. 1870

1	32
2	31
3	30
4	29
5	28
6	27
7	26
8	25
9	24
10	23
11	22
12	21
13	20
14	19
15	18
16	135' 17
17	135' 17

3rd

4th

28450	50'	28529	50'	28608	50'	28663	50'	28687	50'	28742	50'	28821	50'	28900
-------	-----	-------	-----	-------	-----	-------	-----	-------	-----	-------	-----	-------	-----	-------

Robinson

12/ Hutchinson
 7/ 7
 10/ Evans

POSTED

cut grades for lot 8 Block 9 Brookes
 addition.

C. C. May (owner)
 C. A. Nagel (contractor)

Permit #1932

Certificate No. 1807.

Thornton

280.50

280.29

280.08

279.87

279.67

279.46

279.25

279.04

278.83

278.62

278.42

278.21

278.00

50'	1
"	2
"	3
"	4
"	5
"	6
"	7
"	8
"	9
"	10
"	11
50'	12

37d.

1477

cut grades for lots 10-11 Block 9
 Brookes addition.

A. Hitt, Mrs Rafferty (owner)
 J. F. Owen (contractor)

Permit #1926

Cert. 1948-1949

cut grades for lot 12 Block 9 Brookes
 Addition.

Mrs. Chase (owner)
 J. P. Christensen (contractor)

Permit #1938

Certificate No 1808.

Brookes

278.00 78.00 78.21 78.42 282.3 280.5 280.29 280.08 78.00
 278.00 4.00 4.00 4.00 4.00 4.00 4.00 4.00 4.00

cut + walk chks for lots 8-10-11-12

Christensen
 Owen
 Magle

Contractor Lot 12 not improved or
 graded

261.05
 1.26
 262.31

14/ } Hutchison
 16/ } Evans
 104 } Forrance

POSTED

curb grades for lots 3-4-5-6-7-8
 Block 8 Brooks addition

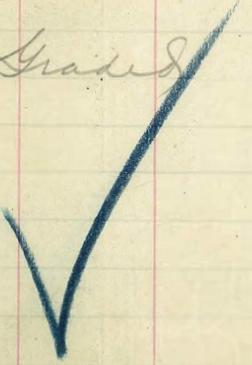
(owner)
 J. P. Christensen (contractor)
 Permit #1940

287.81	85.17	85.00	84.82	84.67	84.50
1.87	4.01	4.12	4.35	4.51	4.68
289.18	84.83	84.17			
	4.85	5.01			

7 Stakes

287.81	85.17	84.83	84.50	84.17
2.50	4.64	4.78	5.31	5.64
289.81				

Chk Hutchison 7/13/05
 Evans

Graded


Thornton

285.50
 285.33
 285.17
 285.00
 284.83
 284.67
 284.50
 284.33
 284.17
 284.00
 283.83
 283.67
 283.50

1
2
3
4
5
6
7
8
9
10
11
12

cont. #
 1973
 #1974
 #1975
 #1975 8
 #1976
 #1977

4th

5th

Brooks

12/ Hutchison
 16/ Torrance
 10/ Evans

POSTED

Subgrades for lots 6-7-8-9-10
 Block 8 Nettle Addition.

Smith (owner)
 J.P. Christensen (contractor)

Permit # 1941

28489	8350	8527			
<u>335</u>	<u>474</u>	<u>295</u>			
28824 H.I.					
28710	317	8350	8317	8283	8250
<u>182</u>	284845	<u>4585</u>	<u>486</u>	<u>520</u>	<u>583</u>
29092					
<u>672</u>					
28400					
<u>4035</u>					
288035 H.I.					

5 Stakes

28485	8350	8283	8250
<u>424</u>	<u>589</u>	<u>626</u>	<u>659</u>
28909 H.I.			

Chk Hutchison > 1/13/05
 Evans
 Graded

28105	28011	7950	8017	8000
<u>127</u>	<u>463</u>	<u>212</u>	<u>456</u>	<u>456</u>
28232 H.I.	212			

Certificate No 1871

Robinson

8

270.

1

870.

Thornton

10	25'	283.50
9	"	283.17
8	"	
7	25'	282.83
6	50'	282.50
18	"	282.17
17	"	281.83
16	"	281.50
15	"	281.17
14	"	280.83
13	"	280.50
12	"	280.17
11	"	279.83
10	50'	279.50

no later than chh
 10/10/05

12/ Hutchinson
 14/ 7000000
 10/ Evans

POSTED

Cont. grades for Lots 1 & 2 Blk 3
 Brooks Add.

B. B. Smith (owner)
 John Stabler (contractor)
 Permit No 1973

289.10	88.11	87.82	87.53
2.94	3.93	4.22	4.51
292.04	92.04	92.04	92.04
	86.95	86.95	86.95
	4.09	4.09	4.09

1 Stalk.

289.10	88.11	87.53
3.69	4.68	5.26
292.79	92.79	92.79

Chk. Hutchinson 12/14/73
 Evans 10/13/04

Graded

Certificate No. 1806



Robinson St

2890	1	
28869	2	
28840	3	
28811	4	
28782	5	
28753	6	
28724	7	3
28695	8	
28666	9	
28637		
28608		
28579		
28550		

Thornton

12 Hutchison
 14 Torrance
 14 Evans

POSTED

Curb Grades for Lots A to F Mc. BIK 388
 Hortons Addition

A. McKie (owner)
 J.F. Over (contractor)
 Permit # 1974

287.40 B.M. 5th + 7th ave
 1.79
 289.19 H.I.
 8.02
 281.17
 2.82
 283.99 H.I.
 6.97
 278.02

84.50
 4.69
 3.39
 8.02
 8.02
 31.83
 4.49

83.67
 5.52
 4.30

82.83
 6.36

82.00
 7.14

79.50
 4.49

9 stakes.

284.95 H.I. 0.45
 82.83
 2.12
 81.17
 3.78


Chk Hutchison
 Evans 7/11/05

Not uncorrected

Certificate No. 1950



Up as



THORN

12 } Hutchison
 13 } Evans
 14 } Lewis

POSTED

Curb Grades for Lots G, H & J, Block 26
 Horton's Add.

W. E. Little (owner.)

Joe Kelly (contractor)
 Permit # 2003

271.88
 201
 273.89
 7.10
 266.29
 2.93
 269.22

265.00
 4.22
 65.25
 3.97
 65.80
 3.72
 65.75
 3.47

5 stakes 4.44

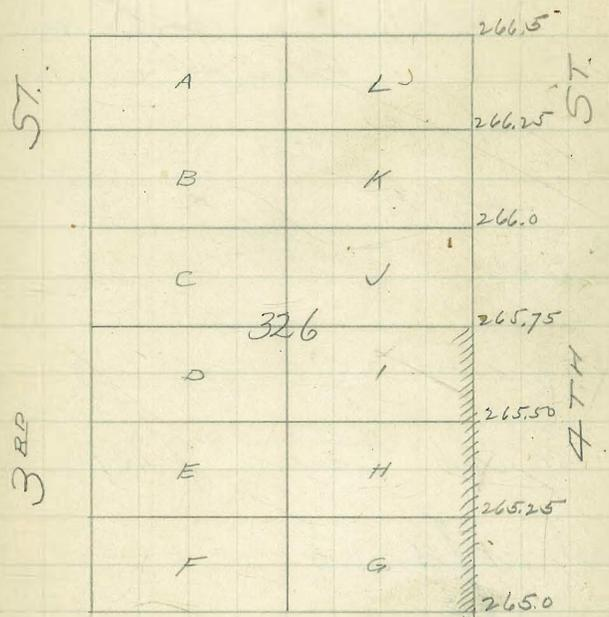
266.29
 2.44

270.73
 5.73
 65.80
 5.23
 65.74
 3.99

Chk Hutchison & Evans 1/13/05

Graded - No RETURN
 Certificate No. 1951

PALM



OLIVE

12/ Hutchison
 13/ Evans
 16/ Lewis

POSTED

Curle Grades for Lowa REC B/L 327
 Horton's Add.

D. P. Wilson (owner)
 J. P. Christensen (contractor)
 Permit # 2002

269.22	74.1	66.75	5.16
<u>2.46</u>		<u>2.47</u>	<u>5.16</u>
266.76		67.00	67.25
<u>5.16</u>		<u>4.72</u>	<u>4.67</u>
271.92	74.1	67.50	
		<u>4.42</u>	

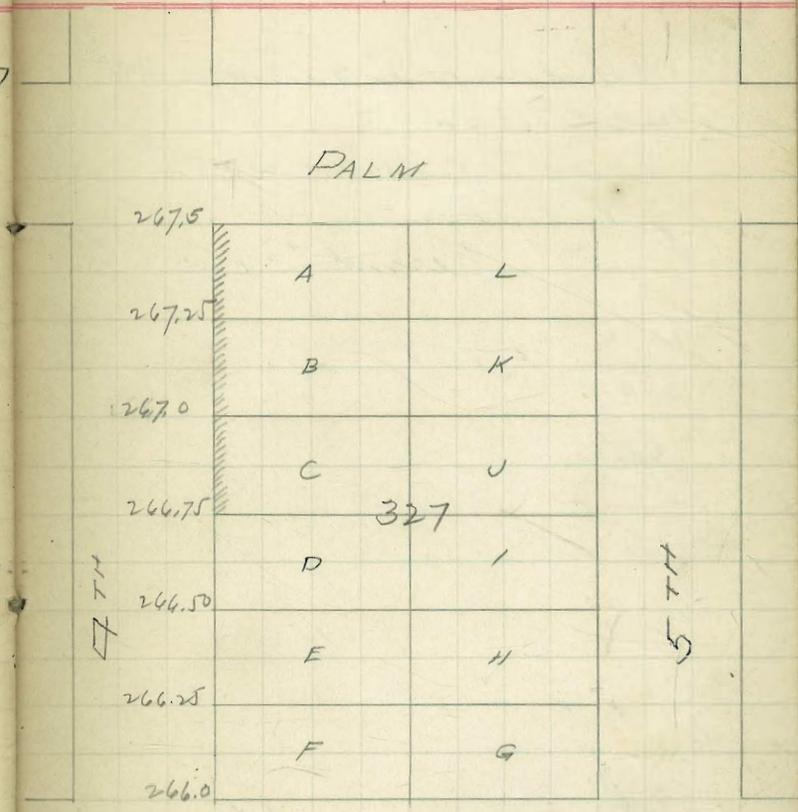
#3 stakes

270.73	74.1	66.75	67.25	67.50
		<u>3.98</u>	<u>3.48</u>	<u>3.23</u>

Chk Hutchison
 Evans 1/13/05

Not enforced

certificate No. 1869



OLIVE

1/25 { Hutchison
 Evans
 Lewis

POSTED

Curb Grades for Lots 3 B 10216 15
 Middleton

Miss Olsson (owner)
 J. P. Christensen
 Permit # 1999

2 3.25 871 2200
 3.15 340
 26.40 711

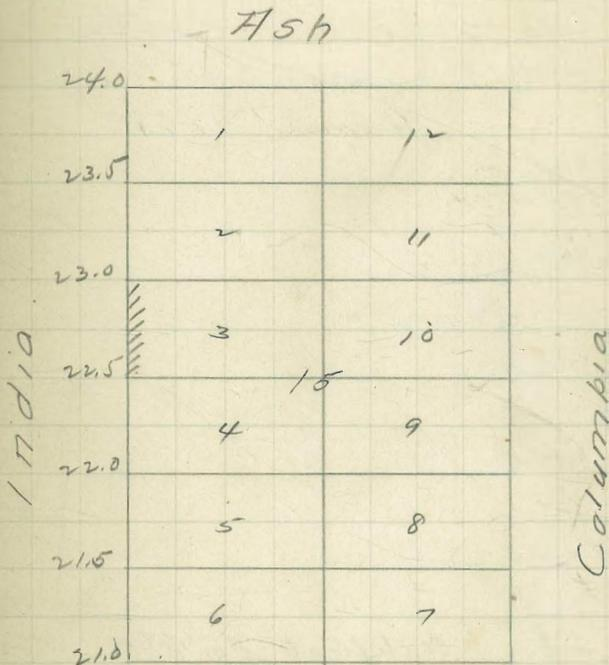
22.5 370
 3.72

1 Stake

Mar. 15, 1905

not in file checked by Leids & Gunn.
 Odk.

Certificate No 2057



A

12/ } Hutchison
 12/31 } Evans
 1/4 } Lewis

POSTED

Cont. Grades for Lots K & L Block 304
 Harlow's Add.

Mr. Allen (owner)
 J. P. Christensen (contractor)
 Permit # 2001

278.02
 5.45
 283.47 4.1

79.00
 2.00

274.00
 5.47

77.00
 6.47

4 Stakes

284.95 4.1 79.00
 5.75 77.00
 293

Chk Hutchison & Lewis 1/11/05

Not Incorred

Certificate No. 1868

THORN

A	L	279.0
B	K	278.0
C	J	277.0
D	I	276.0
E	H	275.0
F	G	274.0
		273.0

3 RD

384

TH

SPRUCE

1/20/05 { Hatel
Remire
W Lambert

POSTED

26

Cont Grades for Lots 283
Block 24 Middletown
J W Weiss owner
J P Christensen owner
Permit #2000

BM 3597 India by Cedar

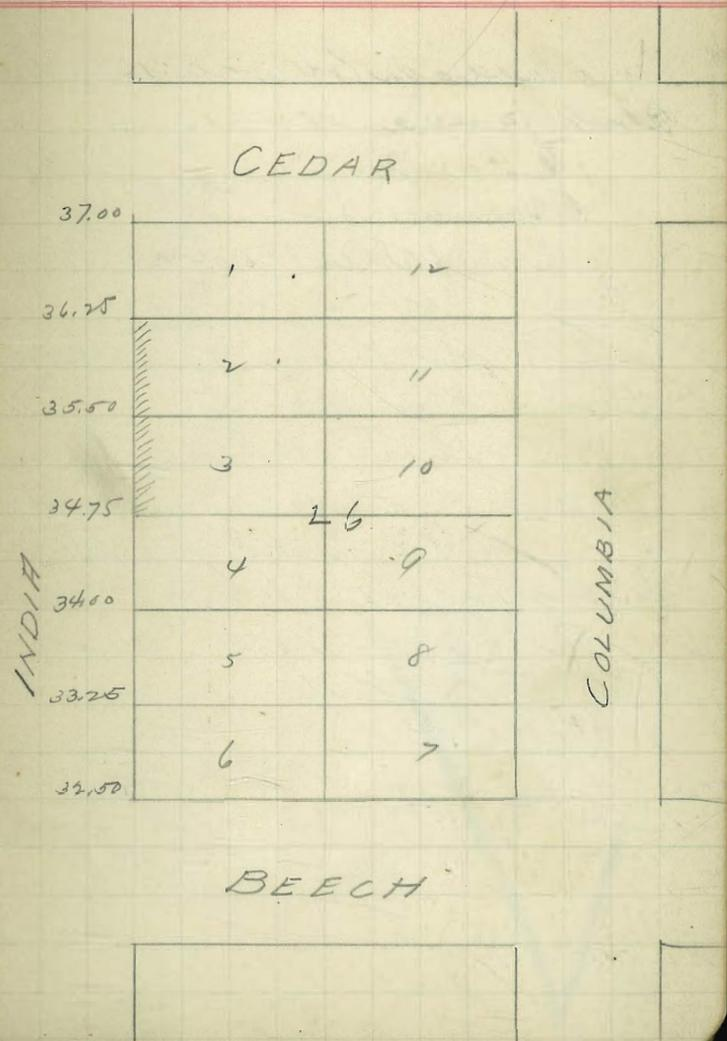
3.51			
41.48	36.25	35.50	34.75
	5.23	5.98	6.73

2 Stakes

Mar. 15, 1905

Checked by Childs & Quinn. O.K.
walk covered

Certificate 2058



12/13/14 { Hueckiaon
Evans
Lynn

#2012

Curb Grades for Lots 485 Block 3
Loma Grande

J. Rascher } owners
C. Williams }

John Stables (contractor)
Permit # 1998

Curb Grades for Lots 9810 Block 3
Loma Grande

V. E. Shaw (owner)

Brown & Wether (contractors)
Permit # 2004

Curb grade for Lot 8 B3 Loma G

#2012 W.B.M. Cornell (owner)
a permit "

J. F. Over. (Cont)

789.65	87.00	87.00	87.85	88.00	88.33	3 stakes holder
3.60	4.77	6.00	4.00	4.00	4.09	1 " over
292.25	87.00	87.85	88.00	88.33	88.33	3 " removed W
292.25	87.00	87.85	88.00	88.33	88.33	
370	87.00	87.85	88.00	88.33	88.33	
288.63	87.00	87.85	88.00	88.33	88.33	
292.59	87.00	87.85	88.00	88.33	88.33	
4.60	87.00	87.85	88.00	88.33	88.33	
287.99	87.00	87.85	88.00	88.33	88.33	
287.99	87.00	87.85	88.00	88.33	88.33	

BROOKES

27

283.5			
284.33	1	13	6
285.17	2	13	5
286.01	3		4
286.83	2		19
287.67	3		18
288.5	4		17
289.33	5		16
289.17	6		15
289.0	7		14
289.83	8		13
287.67	9		12
287.5			11

A TH

5 TH

Chk Hueckiaon Evans 11/3/05
B Standard

Chk Hueckiaon Evans 11/3/05
B Standard

Walnut

1/20/05

Hatch
Rennie
W Lambert

POSTED

Cont Grades for Lot G Block 222
Horlons Add

Henry Bowers (owner)
Will Macdonald (contractor)

Permit # 2029

B11693.08 Front & Elm -

143	85.5	83.0
<u>94.51</u>	9.18	6.68
65.0		
<u>88.01</u>		
1.67		
<u>89.68 HI</u>		

1 Stake

Checked by Childs & Gunn
C.I.K.

Certificate No 21146

FIR

A L

B K

C J

222

D I

E H

F G

78.0	80.5	83.0	85.5	88.0
------	------	------	------	------

ELM

UNION

FRONT

1/3/5 { Hutchison
Evans
Lewis

POSTED

Permit # 2032

Curb Grades for Lots 10 1/2 of
E. & F. on 4th St. Bk. 262,
Hortons.

G. N. Brocislow (Owner)
Joe Kelly (Contractor)

208.18	217.83	15.67	2140
19.675	2.72	3.88	5.55
10.03	7.66	1.67	
<u>206.78</u>	2.88	5.55	
0.18			

206.60	3 Stakes
7.67	
<u>214.27</u> + 1/2	
1.53	
<u>212.74</u> 2m. 4 th + Juniper.	
6.81	
<u>219.55</u> + 1/2	

212.74	219.55	219.55
6.81	2.14	217.33
<u>219.55</u>	5.55V	2.22V

Chk 2/21 Davis
1/5 Pennie
OK.

Certificates 2/21

Kalmia

224.00

222.33

220.67

219.00

217.33

215.67

214.00

A	L	
B	K	
C	J	
262		
D	I	5
E	H	
F	G	

Juniper

FRONT

1/11/05 { Hutchison
Evans
Lewis

Curb Grades for Lots 1 & 2 Block 8
Brookies Add.

A. J. Cornell (owner)
Brown & Winther (Contractors)
Permit # 2042.

28730 B.M.
241
28971 H.H. 85.5 25.33 85.17
 4.21 4.38 4.54

3 Stakes not in.

Certificate No 2036

Thornton POSTED

285.5	1	24	31
285.33	2	23	
285.17	3	22	
	4	21	
	5	20	
	6	19	
	7	18	
	8	17	
	9	16	
	10	15	
	11	14	
283.5	12	13	

Brookies

Hutchison 2/13/05
 Evans
 Lewis

280.34 3.34 ✓ 5.34 ✓ 7.34 ✓

Chk 2/21/05 { Davis
 Rennie

POSTED

Cont grades for lot J. Block 384
 Norton's add.


Chk H. Woolman (owner)
 Brown & Winther (contractor)
 2/13/05 Permit # 2046

Cont grades for lots X-L Block 384
 Norton's add. G-H.

Chk Chas. A. Lang (owner)
 Butler & Winther (contractor)
 2/13/05 Permit # 2035
 Certificate No 2034

782.11 H.L. 76.00 75.00 2 Slopes B & Winther
 611 711
 778.02 75.00 73.00 74.00 3 Slopes Butler & W.
 170 473 672 572
 279.73 H.L. 77.00 712

THORN



3rd

4th

SPRUCE

Hutchinson
Evans
Lewis

280.34

33

POSTED

Curb Grades for Lots D Block 385
Hortons Add.

Carrie C Farnham (owner)
Brown & Wuthers (contractor)
Permit # 2045

Curb Grades for Lots C Block 385
Hortons Add.

Ida Carroll (owner)
Butler & Wunders (contractor)
Permit # 2036


Curb Grades for Lots A & B Block 385
Hortons Add.

W H Woolman (owner)
Brown & Wuthers (contractor)
Permit # 2057

279.12	79.00	78.00	5.11	6.11	7.11	5 Stakes Brown
282.11	81.00	80.00				1 Stake Butler
278.02	79.00	77.00				
282.82	82.00	80.00				
	76.00	78.00				

Lots A-B-D Brown & Wuthers Chk Hutchinson Lewis

THORN



Spruce

1/20/05 { Hotel
 Permit
 W. Lambert. }
 4/11/05 { Hutchinson
 Evans
 Sullivan }

97.63

POSTED

FIR

Curb Grades for Lots 596 Block 31
 Middletown.
 W. W. Whitney (owner)
 J. P. Oyer (contractor)
 Permit # 2052

B.M. 42.62 India Prof Date.

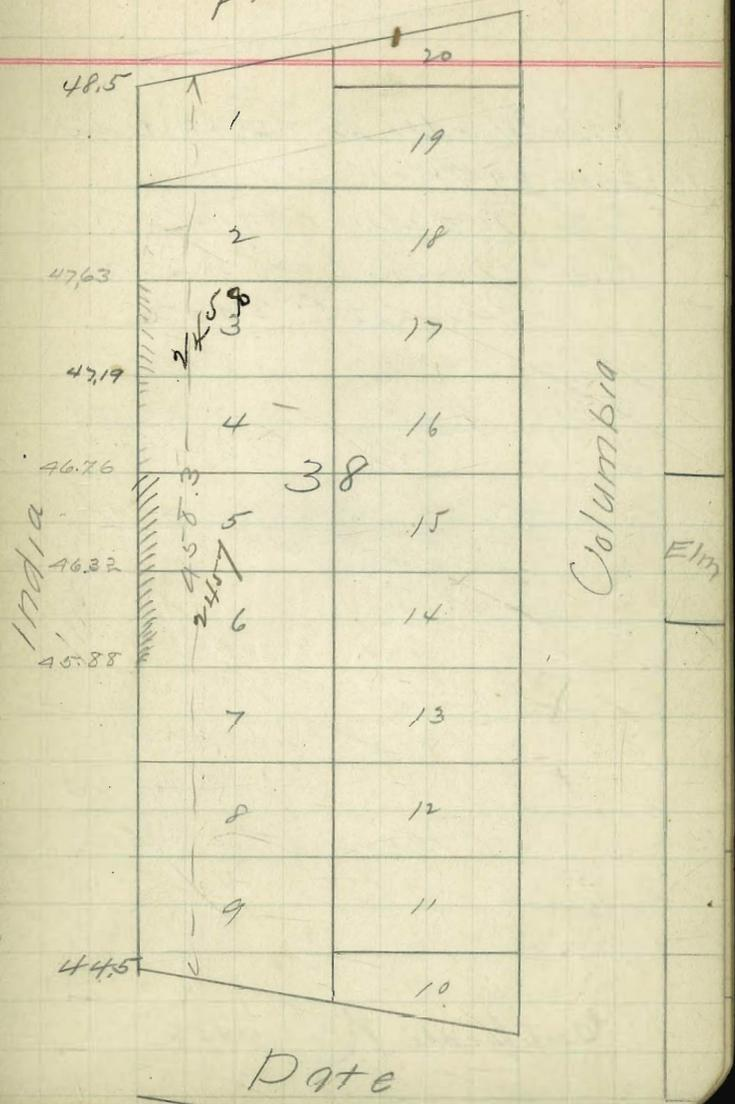
$$\begin{array}{r} 672 \\ 49.34 \text{ HF} \end{array} \quad \begin{array}{r} 46.76 \\ 2.58 \end{array} \quad \begin{array}{r} 46.32 \\ 3.02 \end{array} \quad \begin{array}{r} 45.88 \\ 3.46 \end{array}$$

2 Stakes.

$\begin{array}{r} 49.18 \\ 2.32 \\ \hline 51.50 \text{ HI} \end{array}$	$\begin{array}{r} 47.63 \\ 3.82 \\ \hline 51.45 \end{array}$	$\begin{array}{r} 47.19 \\ 4.21 \\ \hline 51.40 \end{array}$	$\begin{array}{r} 46.76 \\ 4.74 \\ \hline 51.50 \end{array}$	$\begin{array}{r} 45.88 \\ 5.62 \\ \hline 51.50 \end{array}$
$\begin{array}{r} 42.62 \\ 7.67 \\ \hline 50.29 \end{array}$	$\begin{array}{r} 50.29 \\ 4.41 \\ \hline 54.70 \end{array}$	$\begin{array}{r} 50.29 \\ 46.76 \\ \hline 3.53 \end{array}$		

CHK 4/27 Davis
 55 Brooks
 not Graded

Certificates 7457, 7458



1/14 Hatch
 105 Rennie
 W. Lambert

POSTED

Curb grade for lots 1 to 12 in
 Block 39 Middletown
 J. L. Frostw (owner)
 J. T. Over (contractor)
 Permit # 2054

B11642.62 SW Cor India & Date

597	42.50	42.93	43.38
48.59	6.09	5.66	5.21

43.84	44.29	44.74
4.75	4.30	3.85

6 Stakes

50.29	50.29
42.5	44.76
7.79	5.551

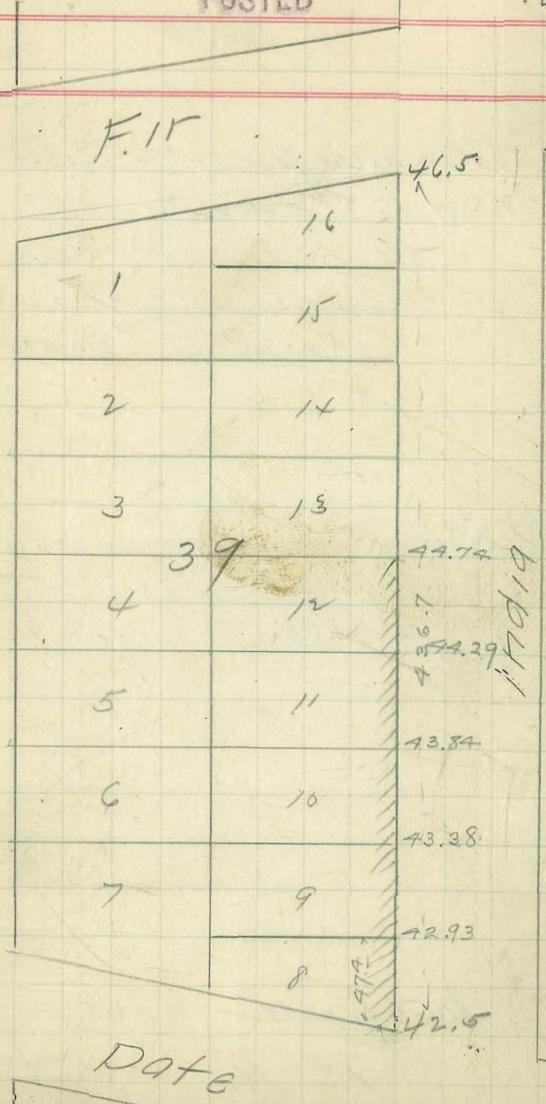
CHK 4/27 { Davis
 05 { Brooks

Not Graded Lots covered

Certificate No 2456

Minimum distance

ARCTIC



11/105 { Hutchinson
Evans
Lewis

POSTED

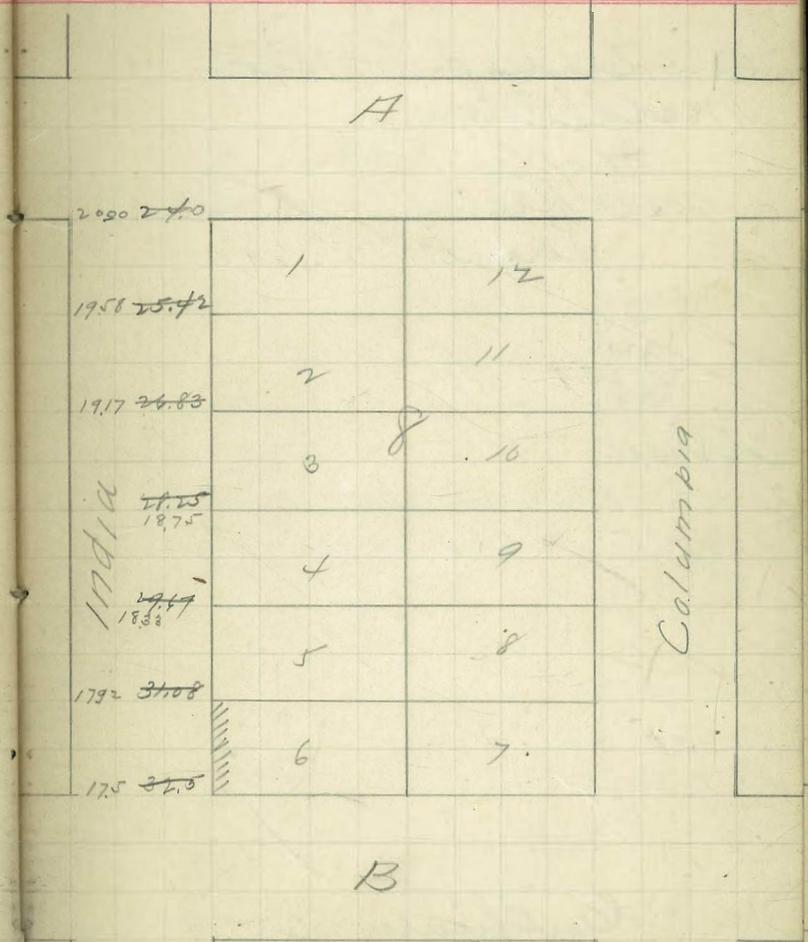
Curb Grads for Lot 6 Block 8
Middletown
Hellen Lowrey
McO'Reilly (contractor)
Permit # 2058

1 8.63 B.M.
3.13
21.76 H.I.
32.50 17.50 17.92
4.26 3.84

V Stakes

Mar. 15. 1905.
Checked by Childs & Gunn.
C.K.

Certificate 2063



Hutchinson
 1/12/ } Evans
 1/5 } Lewis

Cont. Grades for Lot 7 Block 16
 Middletown

Heller owner
 Mr O'Reilly (contractor)
 Permit # 2061

1901	1950	2008
5.34	4.85	4.27
24.85		

2 Stakes

Mar. 15 1905

Checked by Leilds & Gunn.
 O.S.C.

Certificate 2064

POSTED

Ash

		23.0
1	12	22.42
2	11	21.83
3	10	21.25
4	9	20.67
5	8	20.08
6	7	19.5

Arctic

India

A

1/11/05 } Hutchison
 } Evans
 } Lewis

Curb Grading for Lots 6 & 7 Block 3
 Soma Grande
 of B Mannix (owner)
 Mr O'Reilly (contractor)
 Permit # 2060

288.63				
3.58	2.87	87.83	88.17	88.33
292.51	4.34	4.68	4.34	4.18

2 Stakes
 checked by Childs + Quinn
 O.S.

Certificate 2065-

BROOKES

38

283.5		
284.25		
285.17	13	
286.0		
286.83	2	19
287.67	3	18
288.5	4	17
288.5	5	16
288.33	3	
288.17	6	15
288.0	7	14
287.83	8	13
287.67	9	12
287.5	10	11

4 + 10

5 + 4

Walnut

1/14/05 Hatch Permit 4/11/05
 Rennie Hulsehorn
 W. Lambert Evans
 Arison

POSTED

39

Curb Grades for Lots 10 & 11 Block 30
 Middletown

MR. Graham } owners
 P. Brown }
 J. F. Oiler (contractor)
 Permit # 2024

BM 42.62 S.W. Cor. India & Date.

$$\begin{array}{r} 41.9 \\ - 46.81 \\ \hline 4.91 \end{array}$$

$$\begin{array}{r} 41.25 \\ - 5.56 \\ \hline 35.69 \end{array}$$

$$\begin{array}{r} 40.00 \\ - 6.81 \\ \hline 33.19 \end{array}$$

$$\begin{array}{r} 38.75 \\ - 8.06 \\ \hline 30.69 \end{array}$$

R. Stakes

$$\begin{array}{r} 42.62 \\ - 3.88 \\ \hline 38.74 \end{array}$$

$$\begin{array}{r} 41.25 \\ - 5.25 \\ \hline 36.00 \end{array}$$

$$\begin{array}{r} 40.00 \\ - 6.81 \\ \hline 33.19 \end{array}$$

$$\begin{array}{r} 38.75 \\ - 7.75 \\ \hline 31.00 \end{array}$$

$$\begin{array}{r} 38.97 \\ + 6.75 \\ \hline 45.72 \end{array}$$

$$\begin{array}{r} 45.75 \\ - 3.88 \\ \hline 41.87 \end{array}$$

$$\begin{array}{r} 41.25 \\ - 7.00 \\ \hline 34.25 \end{array}$$

$$\begin{array}{r} 38.75 \\ - 5.75 \\ \hline 33.00 \end{array}$$
 Chk. of } Davis
 } Brooks


Covered - not graded

Lot 10 only.

for lot 11 see page 83 this book.

Date

ARCTIC



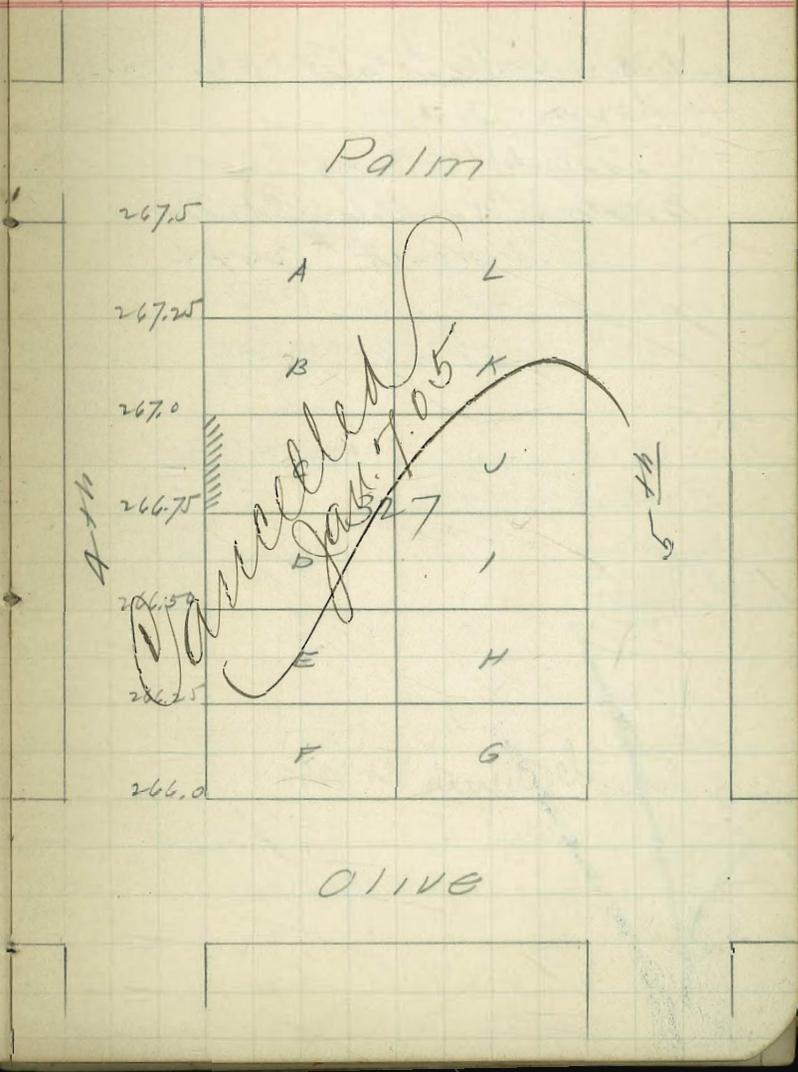
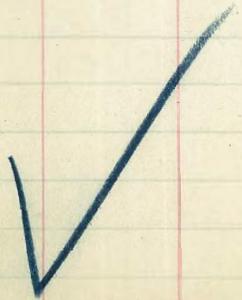
Cedar

* 971

Curb Grades for Lots C Block 3-7
Hortons Add.

May Skinner (owner)
Brown & Winther (contractors)
Permit # 2041

Cancelled
Jan. 17. 05.



1/23/05 { Hotel
W. Lambert
Shaw

7.65
261.62
269.27
8.26
261.03

POSTED

41

7.73
261.22

Curb Grades for Lot of 1/2 1/2 Blk 308
Hortons Add

CT Red/Linking (owner)
Brown & Winthel (contractor)
Permit # 2044

268.65 HF from P. 45-

263.88 263.46 263.25
4.77 5.19 5.40

3 Stakes

269.27 H.I. 6.45 63.46
4.77 5.81
5.82

3 Stakes Bent
7/05 Hutchison
 Evans
 Brooks
 Wrenn

6.200 63.88
7.27 5.39
6.02 5.81
6.02

certificate No 2070

OLIVE

		264.5
A	L	264.08
B	K	263.88
C	J	263.46
		263.25
D	I	262.83
E	H	262.42
F	G	262.0

308

308

Nutmeg

Hutchison
 Evans
 Lewis

POSTED

Curb Grades for Lots G, H, I, J, K, L, M, N, O, P, Q, R, S, T, U, V, W, X, Y, Z
 Hortons Add
 Various Owners
 Brown & Wintner (Contractors)
 Permit # 2040

2781.02	79.50	80.33	81.17	82.00
6.93	5.48	4.62	3.78	2.94
284.95	84.98	84.95	84.95	84.95

6 Stakes

2780.2	285.02	285.02	285.02
7	179.5	281.17	282.83
285.02	53.2	383.3	2.19

CHK $\frac{21}{15}$ { Davis
 Rinne
 OK

Certificates No - 2037 - Lot 1
 " " 2038 - " 4
 " " 2039 - " 2
 " " 2040 - " 2

Upas

A	L	284.5
B	K	283.67
C	J	282.83
D	I	282.0
E	H	281.17
F	G	280.33
		279.5

3rd

THORN

1/23/05 { Hatch
W Lambert
Shaw

252.11
3.09 POSTED

Curb Grades for Lots A to F
Block 284 Holton Add
John H. Snyder, owner
J. T. Over, contractor
Permit # 2022

BN 242.75 4th of Laurel
1240
255.15 243.5 245.08 244.67
 11.65 16.07 8.48

248.25 249.83 251.42 253 -
6.90 3.32 3.73 2.15

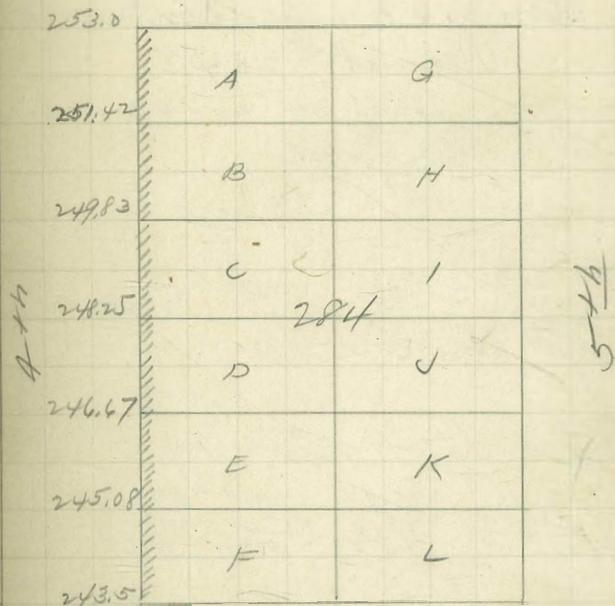
7 Stakes

Not on 2/1/05

Checked by Childs & Gunn
O.K.

Certificate No 2345

Maple



Laurel

11/15
 { Hutchinson
 Evans
 Lewis

POSTED

Curb Grades for Lots A, B, C, & D

Blk 354 14th St Add

Various Owners

Brown & Winthorpe Contractors

Permit # 2043

5.99 272.30 B.M. Red 4 4 1/2
~~4.65~~
 276.65 H.L.

272.30 270.50 707.5 7000
~~3.15~~ 4.95 5.20 5.45
 275.45 H.L.

6.75
 269.50 6.95 278.88
~~10.20~~ 5.70 5.95

279.70 H.L.
 278.88
 278.88 5 Stakes


1 Stake set for Return 11/15/05 Hutchinson Lewis

272.3 275.19 275.19 275.19
 2.89 270.5 270 269.5
 275.19 4.69 5.19 5.69 ✓

chk 2/21/05 { Davis
 Pennel
 O.K.

Certificates No 2041-2042-2043

Redwood



Quince

1/23/05 { Hatch
W Lambert
Shaw

POSTED

45

Curb Grades for Lots A & B
Block 307 Horton's Add
A, B Carver (owner)
J. Over (contractor)
Permit #2021

B.M. 271.38 5th and Olive

$$\begin{array}{r} 211 \\ 273.79 \\ \underline{7.2} \\ 266.29 \\ \underline{2.36} \\ 268.65 \text{ HI} \end{array}$$

$$\begin{array}{r} 265.5 \\ \underline{3.15} \\ 269.67 \\ \underline{3.98} \\ 269.27 \text{ HI} \end{array}$$

$$\begin{array}{r} 265.08 \\ \underline{3.57} \\ 266.55 \\ \underline{2.72} \\ 269.27 \text{ HI} \end{array}$$

Stakes — $\begin{array}{r} 265.5 \\ \underline{3.77} \\ 269.05 \\ \underline{4.2} \\ 271.7 \end{array}$ $\begin{array}{r} 265.08 \\ \underline{4.19} \\ 269.27 \end{array}$ $\begin{array}{r} 264.67 \\ \underline{4.60} \\ 269.27 \end{array}$
 Stakes used 1/15
 Hutchison
 Evans
 Brooks
 Wittman

$$\begin{array}{r} 266.55 \\ \underline{2.98} \\ 269.53 \end{array}$$


$$\begin{array}{r} 269.53 \\ \underline{265.5} \\ 4.03 \end{array}$$

$$\begin{array}{r} 269.53 \\ \underline{264.67} \\ 4.86 \end{array}$$

chk 2/1/05 { Davis
Pennie

Not Graded
Certificate No 7356

OLIVE



1/23/05 { Hatch
W Lambert
Shaw.

POSTED

cut grades for all of Block A
Middletown.

West Coast Lumber Co. (owner)
J. J. Over (contractor)
Permit #2079

B.M. 18.30 India & C
 $\frac{1.88}{26.18}$ $\frac{16}{4.18}$ $\frac{15.82}{4.36}$ $\frac{15.35}{4.83}$ $\frac{14.89}{5.29}$

$\frac{14.43}{5.75}$ $\frac{13.96}{6.22}$ $\frac{13.57}{6.68}$

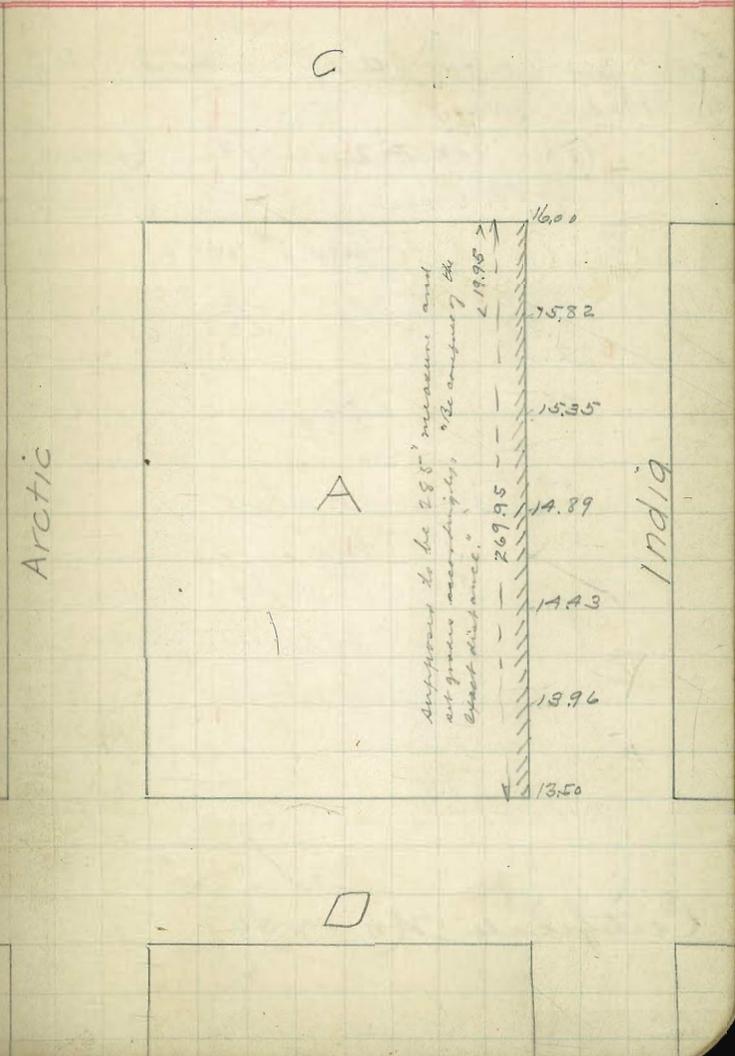
6 Stakes

Mar. 15, 1905

Checked by Childs & Gunn
R.K.

Incomplete, curbs left out as
drives ways to lumber yard

Certificate No 2366



1/20/05 { Halld
Rennie
W. Sambert

POSTED

47

Curb grades for all of unnumbered lot
6 Middletown.

West Coast Lumber Co. (owners)

J. F. Over (contractor)

Permit # 2078

BM. $\frac{18.30}{3.98} = 22.28$ $\frac{16.33}{5.95} = 22.28$ $\frac{14.25}{6.03} = 20.28$ $\frac{16.17}{6.11} = 20.28$ $\frac{16.08}{6.20} = 22.28$

India & C.

$\frac{16.0}{6.28} = 22.28$

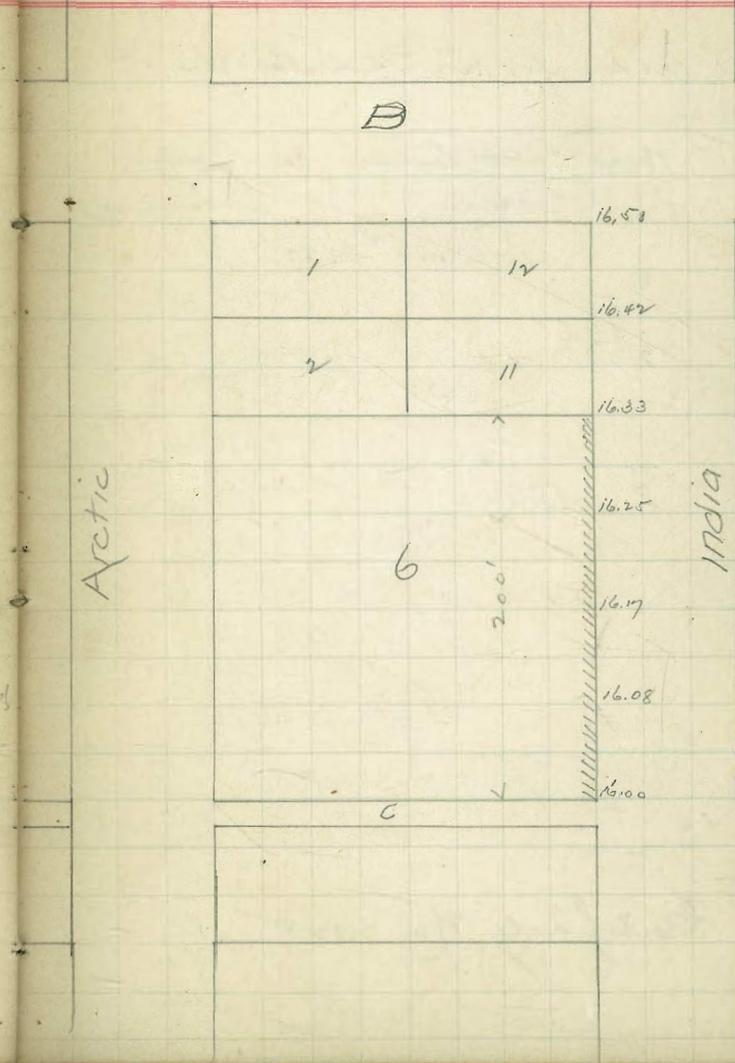
5 stakes no return

Mar. 15 1905

Checked by Childs & Gunn

Not complete - breaks
in curb at driveway to lumber yard

Certificate No 2367



1/20/05 { Hatch
Rennie
W Sainbert

POSTED
674
1554

Level grades for north 135' Block B
middle town

West Coast Lumber Co (owner)
J. F. Over (contractor)
Permit # 2077


B.M.	18.30	India	17.00	16.5	16.0	15.65
	395					
	22.25		5.25	5.78	6.28	6.63

2 Stakes

Mar. 15 1905

Checked by Childs & Gunn
O.K.

Certificate No 2328



1/21/05 Hatch
 Permit
 U.S. Patent

POSTED

49

Cut grades for lot 1 Block 13 Brooks
 Add.

Edward (owner)
 J. P. Christensen (Contractor)

Permit # 2073
 Certificate No 2059-2060

Cut grades for lot 2 Block 13 Brooks
 Add.

E. J. Swayne (owner)
 J. F. Over (Contractor)

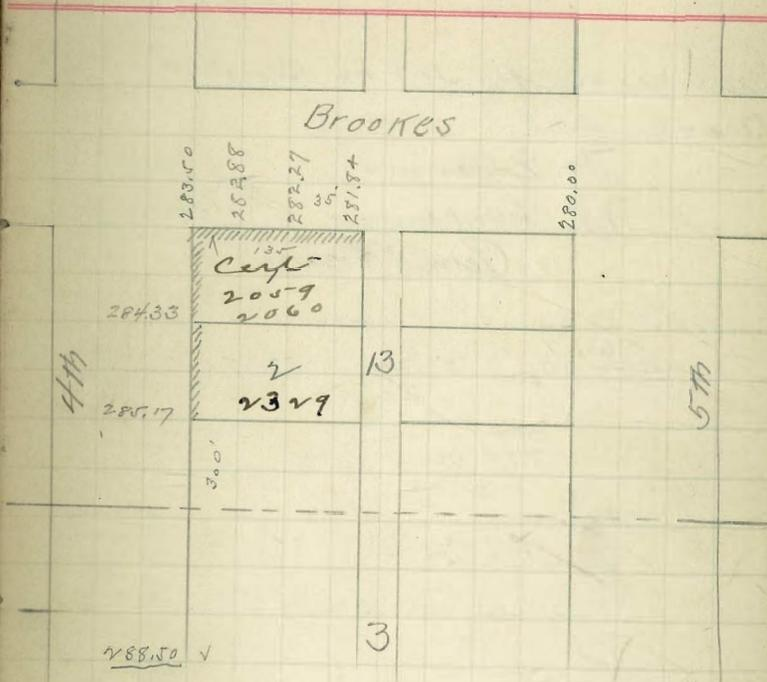
Permit # 2080
 Certificate No 2059

B.M.	280.33	5 th & 13 th Brooks		
	6.67			
	287.00	281.84	282.27	282.83
	2.67	5.16	4.73	4.12

284.33	283.50	284.33	284.33	283
5	3.50	2.67	287.00	283
289.33			287.00	283
285.17			287.00	283
4.16			287.00	283

G. Maher
 Certificate No 2059-2060

Checked by E. R. Childs & Son
 O.K. 3/18-05



1/21/05
 Hatch
 Remice
 W Samibert

POSTED

55

Curb grades for lot 17 Block 8
 Brooke add.

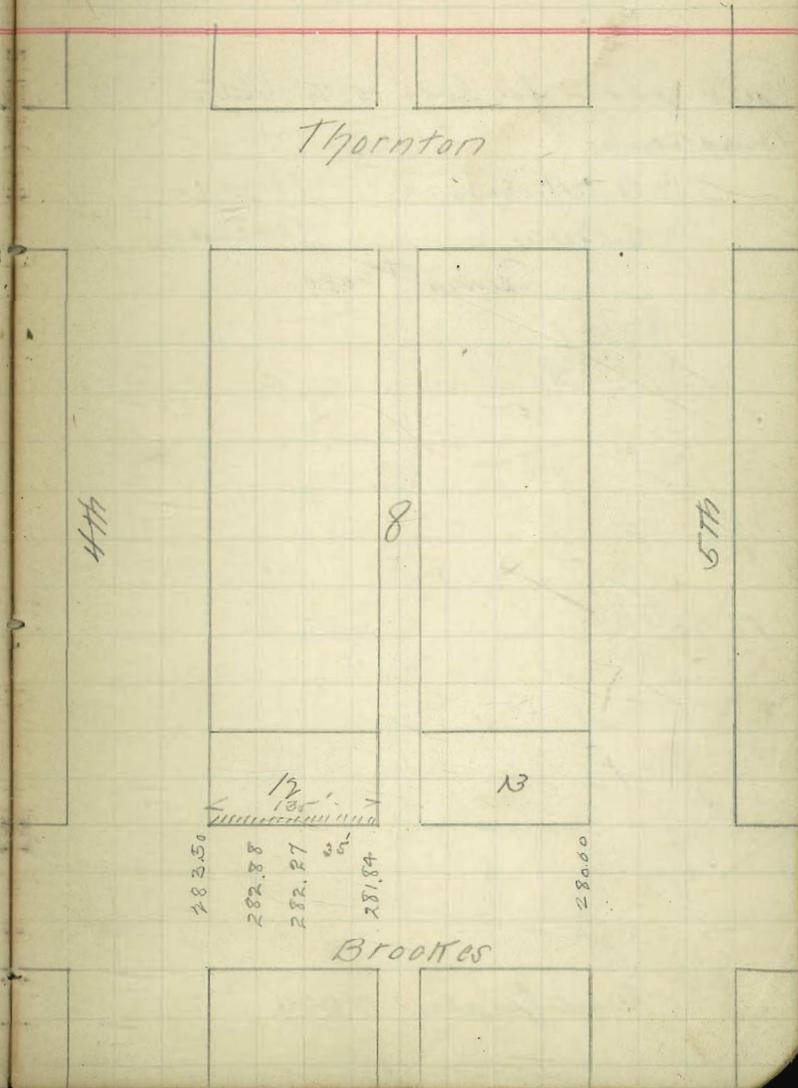
Dr. Polhemus (owner)
 J.P. Christensen (contractor)
 Permit # 2074

B.M. 280.33 6th of Brooke
 6.67
 287.00 281.84 282.27 282.55
 5.16 4.73 4.12

| 283.50
 3.50

3 Stakes
 Checked by Childs ^{owner} O.K.

Certificate 2124



1/16/05 { Steelchison
Lewis
Shaw
Brooks

Measure through Block
and give grades accordingly.

51

Fir POSTED

Cut grades for lots 15-16 Block 39
Middletown.

C. A. Utterberg (owner)
M. O. Reilly (contractor)
Permit # 2089

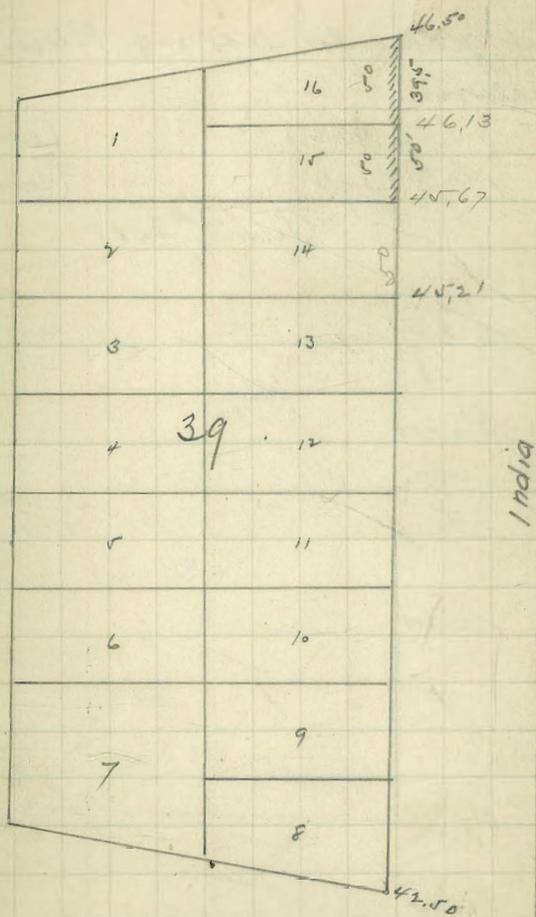
4262		39.5
5.57		93
48.13		1155
2.7		3555
45.42	45.21	3678.5
5.01	5.22	73
	5.22	50
50.43	45.87	46.50
1.25	476	3.93
B.M. 49.18	430	
	50.43	
	1.87	45.5
		1.93

4 Stokes

Mar 15, 1905

Checked by Childs & Gunn
C.K.

Certificate 2066



Date

1/26/05 } Hutchison
 Lewis
 Shaw
 Brooks

POSTED

Curb grades for lots 8-9 Block 34
 Middletown.

C. L. Janda (owner)
 C. A. Nagle (contractor)
 Permit # 2088

63.31				
1.51	61.00	60.10	59.19	
64.82	8.52	4.72	5.63	
	57.48			
	5.82			

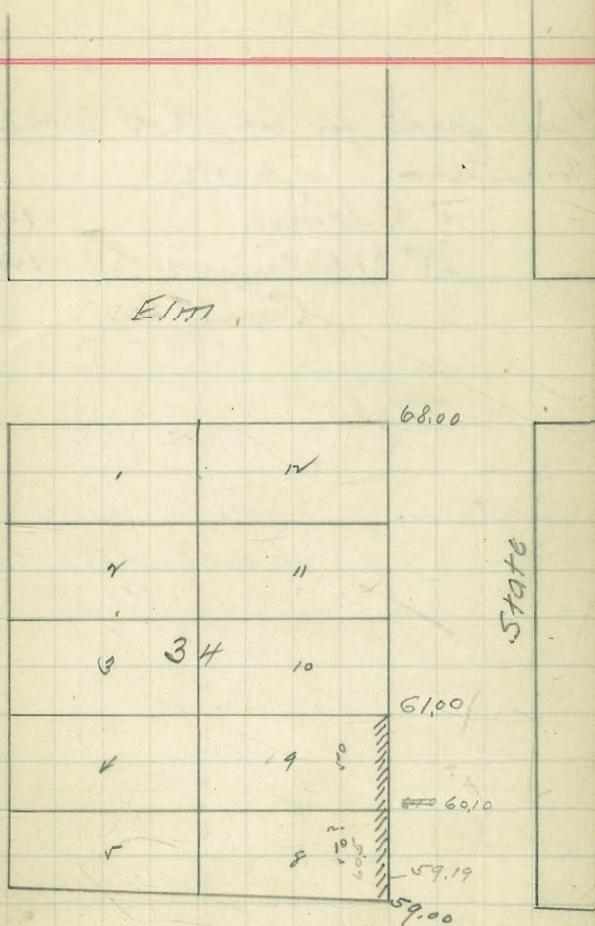
4 Stakes

at Mar. 11, 1905
 checked by Childs & Gunn.
 O.K.

not graded.

Certificate No

Columbia



Date

1/26/05 } Fulchison
 Lewis
 Shaw
 Brooks

Cont grades for lots A.B.C. Block 304
 Horton's add.

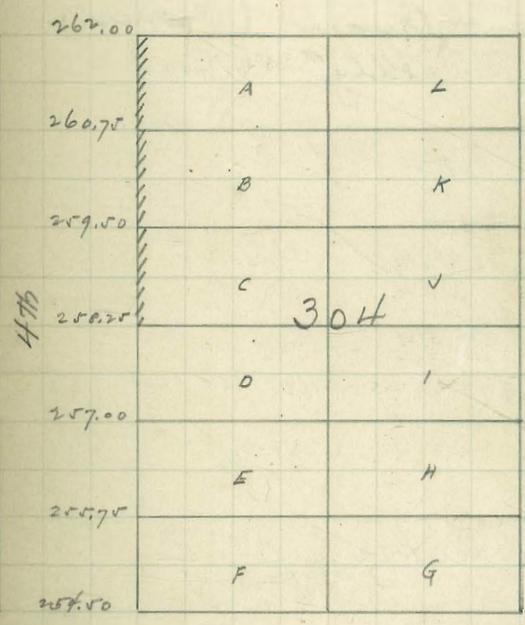
J. Stought (owner)
 J.P. Christensen (contractor)
 Permit # 2053

261.67			
3.66			
265.28	41/4	62.00	60.75
		3.28	4.53
			5.78

5 Stakes 58.25
 7.03
 checked by Childs + Gunn
 D.K.
 3/15

Certificate No 2053

Nutmeg



Maple

4/8/05
 K. L. Johnson
 Edmund
 Brooks
 Tharr

POSTED

54


Curb grades for Lot a
 Block 213 Horton's add.

Frank Ryder (owner)
 O'Reilly (cont)

122.13	128.32	128.32	121.00	121.00
6.19	7.32	123.25	2.25	4.50
128.32	128.32	5.07	128.25	125.50
2.25	2.92	128.32	128.32	
130.57	126.50	2.82	125.50	
	9.30			
	134.80		128.32	
	130.44		2.25	
	4.40		128.25	
	4.33		5.07	
	.47		121.00	
			1.12	
			122.12	
			28.32	
			122.12	
			6.20	

No of Slakes set "2"
 checked by Childs & Gunn
 P.K.

Certificate No



Cedar

$\frac{2}{24}$ } Davis
 $\frac{24}{25}$ } Lewis
 $\frac{25}{26}$ } Brooks.

POSTED

55

Curb Grader for Lots 9, 14, 19 Block 302
Horton's Add.

B. W. Woodward (owner)

M. O'Reilly (cont.)

Permit # 2176


$\frac{252.11}{2.92}$	$\frac{255.03}{25.00}$	$\frac{255.03}{250.83}$	$\frac{255.03}{251.67}$	$\frac{255.03}{252.50}$
ϕ 255.03	5.03	4.20	3.36	2.53

H/Platts

checked by Childs & Gunn.
O.K.

vertical 2067

Nutmeg St



Maple St

24 } Davis
 24 } Lewis
 05 } Brooks

POSTED

56

Curb Grades for Lot A Block 200
 Horton's Add

Miss G. B. Hatch (owner)
 J. P. Christensen (cont.)
 Permit # 2174

$\frac{212.74}{11.74} = 224.48$ $\frac{224.48}{224} = 224.48$ $\frac{224.48}{224.53} = 2.15$
 $\phi 224.48$ $0.48 \checkmark$ $2.15 \checkmark$

1 Stake

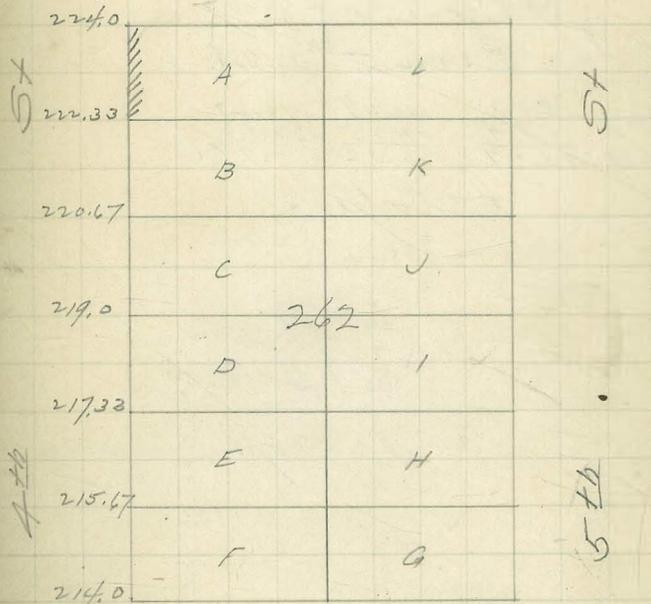
224.68

CHK $\frac{28}{05}$ } Davis
 Brooks

Not Graded

Certificate No 2477.

Kalmia St¹



Juniper St

$\frac{2}{257}$
 $\frac{105}{15}$

Davis
 Lewis
 Brooks

POSTED

Cont Grades for Lot 1 Block 43
 Middletown.

Belouchi M Carson (owner)

J. Kelly (cont.)
 Permit # 2164

$\frac{49.18}{1.57}$
 $\frac{50.75}{46.42}$
 $\frac{50.75}{46.0}$
 $\frac{4.33}{4.75}$
 3 stakes
 $\frac{6.01}{44.74}$
 $\frac{6.27}{51.01}$

Stakes found for survey 4/6/5

$\frac{44.74}{5.69}$
 $\frac{50.43}{5.69}$

Chk $\frac{10}{105}$

Covered & not Graded

Certificate # 3 2403

Grape St

46.0			
St 46.42	1	12	St
	2	11	
46.83	3	10	
47.25	4	9	
47.67	5	8	
48.08	6	7	
48.5			

India

Columbia

FIR St

2/ Davis
 25/ Lewis
 14/ Brooks

POSTED

59

Curb Grades for Lot 3 Block 3 /
 Middletown

A. W. Gilbert (owner)

Joe Kelly (cont.)

Permit # 2163

42.62	46.79	46.79
4.17	42	40.75
46.79	4.79 ✓	6.04 ✓

3.74	4.26	43.25
42.62		3.11
46.36	J.J.	40.75
		6.61

46.62	4.62 ✓
	5.87 ✓

Chk $\frac{4}{17}$ } Davis
 $\frac{55}{17}$ } Brooks

O.K.

Certificate 2405

Date St

44.50	1	12	
43.25	2	11	St
42.00	3	10	
40.75	31		
39.50	4	9	
38.25	5	8	
37.00	6	7	Columbia

Cedar St

$\frac{2}{25} \left\{ \begin{array}{l} \text{Dams} \\ \text{Lewis} \\ \text{Brooks} \end{array} \right.$

POSTED

60

Curb Grades for lot F Block 38
New San Diego.

F.W. Wakefield (owner)

Joe Kelly (cont.)

Permit # 2162

$\frac{11.90}{3.30} \quad \frac{15.20}{11.50}$
 9 15.20 3.70 ✓

1 stake

$\frac{11.90}{3.57} \quad \frac{15.47}{4.47} \quad 3.17$
 6 15.47

Chk $\frac{4}{18} \left\{ \begin{array}{l} \text{Dams} \\ \text{Brooks} \end{array} \right.$
 Covered

Certificate No 2404

		F	ST	
	14.0			
ST	13.5	A	L	ST
		B	K	
	13.0			
		C	J	
	12.5		38	
		D	I	
Columbia	12.0			
		E	H	State
	11.50			
		F	G	
	11.0			
		G	ST	

$\frac{2}{25}$ } Davis
 $\frac{05}{25}$ } Lewis
 Evans
 Brooks

POSTED 61

Cont. Grades for lots B to L Block 263
 Horton's.

C. Jenks (owner)
 C. C. Nagle (Cont.)
 Permit # 2180

212.74	223.78	223.78	223.78	223.78
11.04	213	214.67	216.33	218.0
φ 223.78	10.78 ✓	9.11 ✓	7.45 ✓	5.78 ✓

223.78	223.78	223.78
219.67	221.33	223
4.11 ✓	2.45 ✓	.78 ✓

9 stakes

214.68	6.68 ✓
213	
11.68 ✓	11.68 ✓

Chk $\frac{4}{28}$ } Davis
 $\frac{05}{28}$ } Brooks
 Not Graded

Certificate No 2475

Kalmia St

ST	A	L	223.0	ST
	B	K	211.33	
	C	J	219.67	
	263		218.0	
	D	I	216.33	
	E	H	214.67	
ST	F	G	213.0	ST

Juniper St

$\frac{2}{25}$ } Davis
 Lewis
 $\frac{15}{15}$ } Brooks

POSTED

32

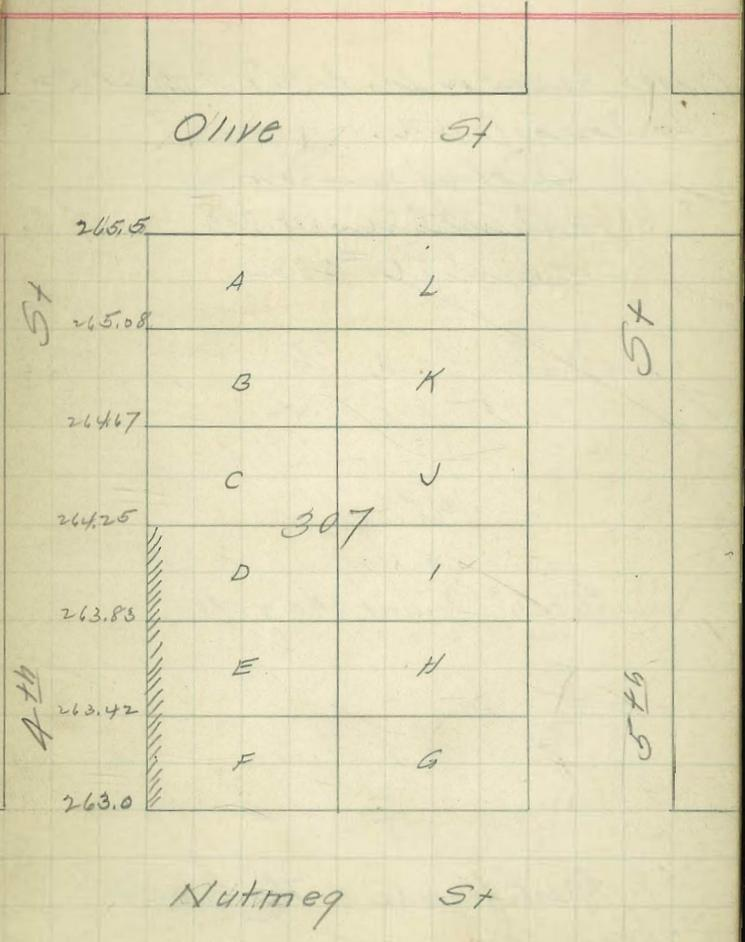
Cont. Grade for Lots D-E & F Block 307
 Hortons Add
 F.L. Keating (owner)
 C.A. Nagle (cont.)
 Permit # 2146

261.62	267.49	267.49	267.49	267.49
5.87	263	263.42	263.83	264.25
267.49	4.49	4.07	3.66	3.27

4 stakes

Checked by bluids & Gunn. OK
walk covered.

Certificate No 2061



Curb made for Lots K & L Block 308
Horton's Add.

A. Higgins (owner)

J.P. Christensen (cont.)

Permit #2130

Walk laid $\frac{2}{20}$ } Davis
 $\frac{25}{25}$ } Lewis
 Brooks
Checked by Childs & Gunn.
O.K.

3/15

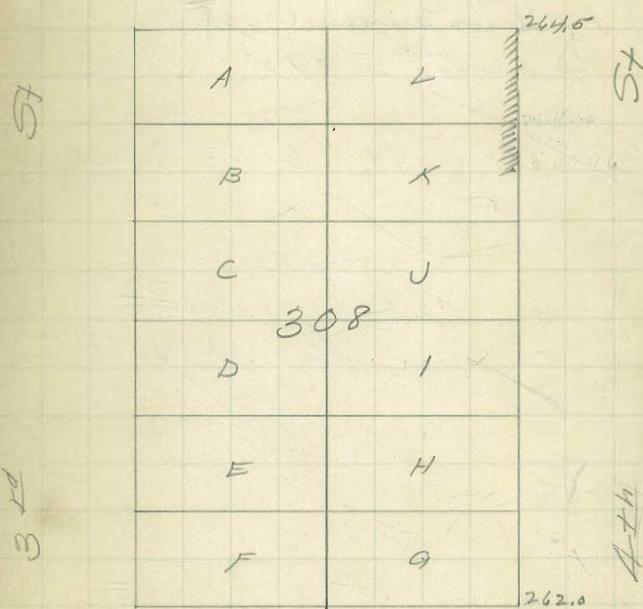
* 1129

Duplicate Permit No 2195

Certificate No 2054

POSTED

Olive St



Nutmeg St

$\frac{2}{28}$
 $\frac{05}{05}$

Davis
 Lewis
 Brooks

POSTED

65

Cont Made for Lto C & D Block 259
Horton

A. R. Schumpf (owner)
 Brown & Wantho (contractors)
 Permit # 2182

$\frac{212.74}{1.70}$	$\frac{214.44}{210.83}$	$\frac{214.44}{209.75}$	$\frac{214.44}{208.87}$
$\frac{214.44}{214.44}$	$\frac{3.61}{3.61}$	$\frac{4.69}{4.69}$	$\frac{5.77}{5.77}$

3 stakes

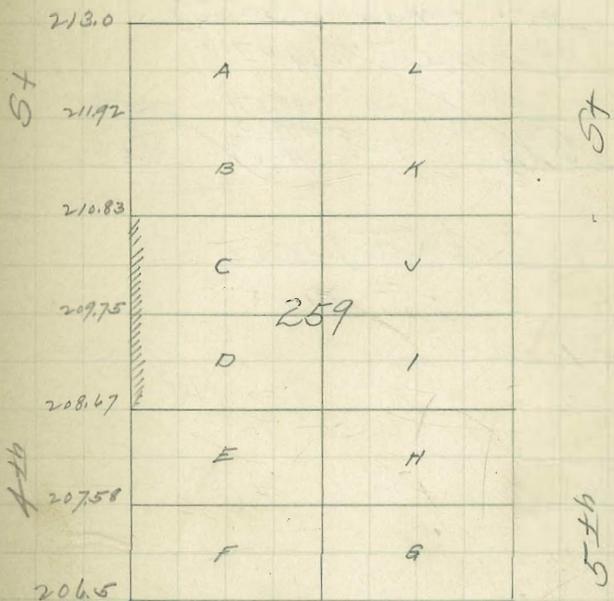
$\frac{212.74}{2.26}$	$\frac{215.0}{210.83}$	$\frac{215.0}{218.67}$
$\frac{215.0}{215.0}$	$\frac{4.17}{4.17}$	$\frac{6.33}{6.33}$

$\frac{4}{20}$
 $\frac{05}{05}$

Davis
 Brooks
 a.k.

Certificate No 21438

Juniper St



1 V4 St

$\frac{3}{7}$ { Davis
 Lewis
 05 { Brooks

POSTED

66

Carb. Waste for Lot 6 Block 20
 Middletown

E. Linhardt (owner)
 J. F. Jones (cont)
 Permit # 2187

6375	38.54	38.54	38.54
479	33	3433	3570
38.54	5.54	4.19	284

3 Stapes

Mar. 15, 1905
 checked by Childs & Gudwin
 O.K.

Certificate No 2012

Beech St

1 12 St

2 11

3 10

20

4 9

5 8

6 7

35.0
 34.36
 35.70
 37.05
 38.48
 ST

St

Columbia

State

$\frac{3}{22}$ } Davis
 $\frac{05}{05}$ } Brooks
 Shaw

POSTED 67

Comb Grades for Lots K & L Block 326
 Horst's Addition

Sydney Thomas (owner)

J. J. Over (cont.)

Permit # 2211

$\frac{266.55}{4.39}$	$\frac{270.94}{265.75}$	$\frac{270.94}{266.2}$	$\frac{270.94}{266.25}$	$\frac{270.94}{266.5}$
270.94	5.19	4.82	4.69	4.42

.25 high

3 stakes

$\frac{266.55}{4.39}$	$\frac{270.6}{265.75}$	$\frac{270.6}{266.5}$
270.6	4.75	4.1


Chk $\frac{4}{28}$ Davis

$\frac{05}{05}$ Brooks

OK

Certificate No 2468

Palm St



Olive St

3 } Davis
 22 } Brooks
 05 } Shaw

POSTED

Airt. Grades for Lot A Block 192
 Horton Add

Mrs. Timenaw Crown
 C. A. Nagle (cont)
 Permit # 2215

67.66	70.09	70.09	70.09
<u>2.43</u>	<u>2.78</u>	<u>65.97</u>	<u>64.15</u>
70.09	2.29	4.12	5.94


old ch. at N.W. Cor 59 this about 14' high
 2 stakes

67.66	
<u>2.53</u>	
70.19	2.39 + 1.04 ✓

Chk $\frac{4}{27}$ } Davis
 $\frac{5}{5}$ } Brooks
 Not Graded

Certificate No 2439

Ash



Brooks St

St

1

6

St

11

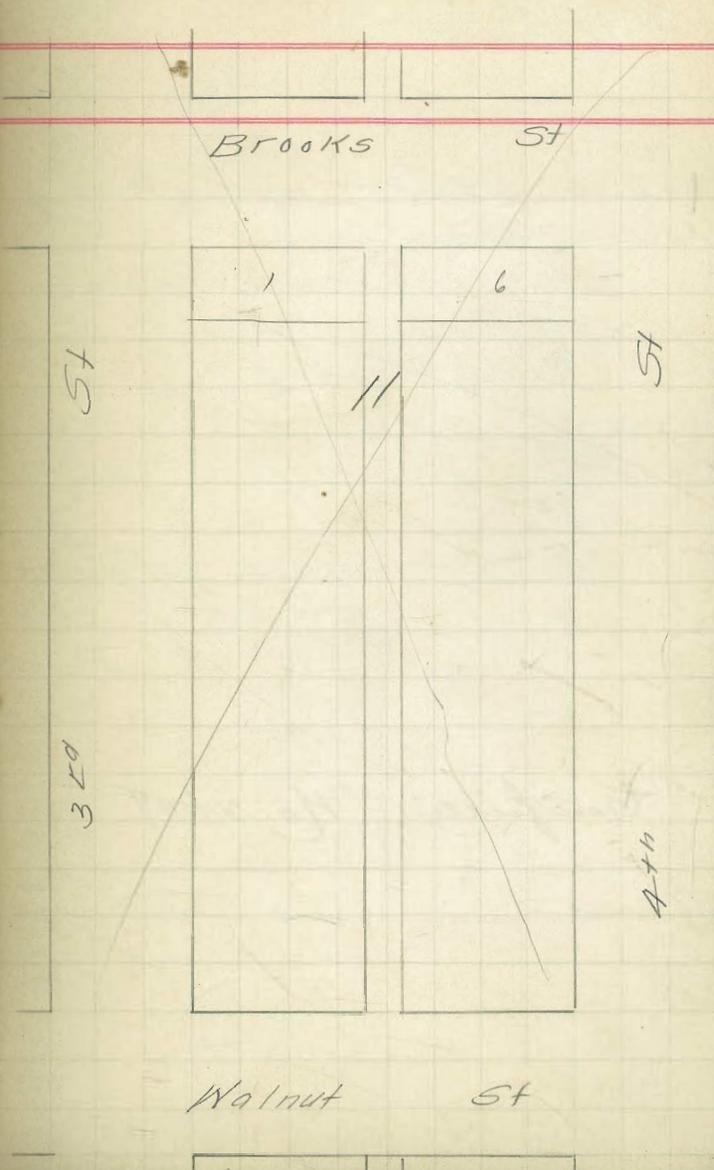
St

3rd

4th

Walnut St

St



$\left. \begin{array}{l} 3 \\ 24 \\ 05 \end{array} \right\} \begin{array}{l} \text{Davis} \\ \text{Brooks} \\ \text{Shaw} \end{array}$

POSTED

70

Cert. Grades for Lots K & L. Block 302 of
 Hortons. Add.

Albert Schoonover (owner)

J. T. Orw. cont

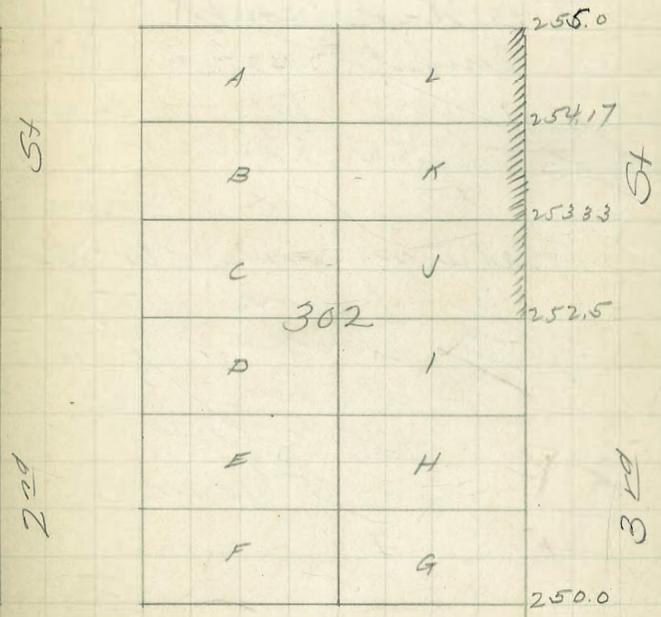
Permit # 2219

252.5	258.69	258.69
6.19	255	254.17
258.69	3.69	4.52

Walk already in all $\left. \begin{array}{l} 3 \\ 24 \\ 05 \end{array} \right\} \begin{array}{l} \text{Davis} \\ \text{Brooks} \\ \text{Shaw} \end{array}$
 OK.

Certificate No 2409

Nutmeg



Maple St

Curl Grades for Lot 4 Block 3
Middletown

George Fleet (owner)
C. A. Nagle (cont.)
Remmit # 2220

38.97	4983	4983
10.86	485	48.33
49.83	1.32	1.50

Between Curls - Cbs Check

3	} Davis
24	
05	

chk	} Shaw
4	
27	} Davis
05	
	} Brooks

Certificate No 2440

Date

49.0		
48.83	1	12
48.67	2	11
48.50	3	10
48.33	4	9
48.17	5	8
48.0	6	7

Columbia

State

Cedar

Cont. Grades for lot E Block on
New San Diego

G. Favore (owner)

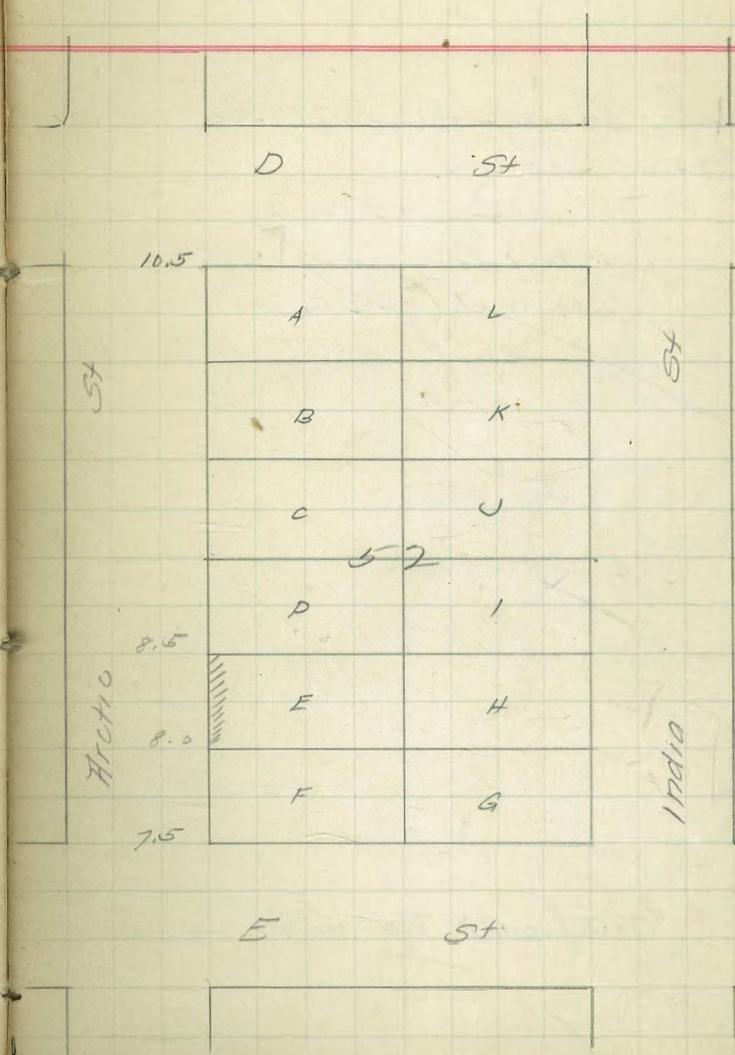
J. F. Jones (cont)
Permit # 2201

"Grades set"

80 ✓	
3.91	3.95 ✓
11.95	3.45 ✓

chk. $\frac{4}{27}$ } Davis
 $\frac{05}{05}$ } Brooks
 O.K.

Certificate No 2450



$\frac{3}{27}$ } Davis ^{3/30} { Hutchison
 } Brooks { Evans
 $\frac{05}{}$ } Shaw { at Surin

Curb Grades for Lot 78-99-10 Block 42
Middletown

Various (owner),
Brown & Knutson (conts)
Permit # 2222

$\frac{49.18}{3.09}$	$\frac{57.27}{46.08}$	$\frac{52.27}{45.67}$	$\frac{52.27}{45.25}$	$\frac{52.27}{44.83}$
6 52.27	6 46.19	6.60	7.02	7.44

4 stakes

$\frac{49.18}{276}$	$\frac{4650}{540}$	$\frac{4698}{586}$
51.94		

Chk $\frac{4}{27}$ } Davis
 } Brooks

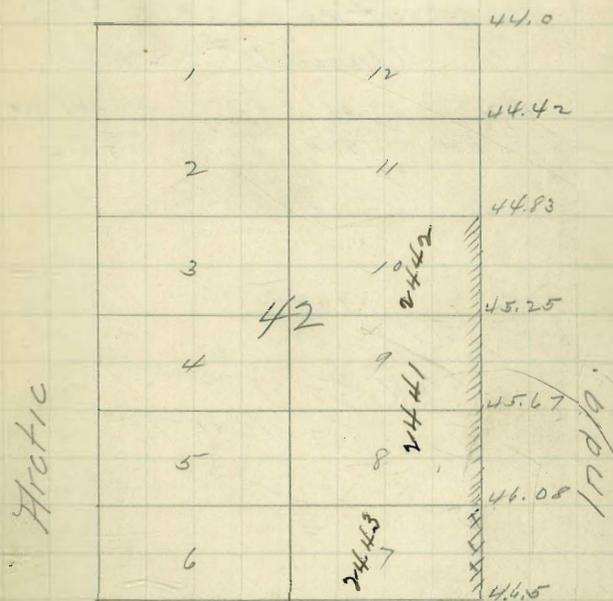
O.K.

Certificates No 2441. 2442.

POSTED

73

Grape



FIT

$\frac{3}{27} / \frac{05}{05}$ { Davis }
 Brooks }
 Shaw }

Curb Grades for Lot 78-99/10 Block 42
 Middletown

Various (owners)
 Brown & Knutson (conts)

Permit # 2222

49.18	57.27	52.27	52.27	52.27
3.09	46.08	45.67	45.25	44.85
6.52.27	6.11.91	6.60	7.02.21	7.44

4 stakes

49.18	46.50	46.08
276	5.44	5.86
51.94		

Chk 47 { Davis }
 05 { Brooks }

O.K.

Certificate No 2441.2442.

POSTED

74

Juniper

49.0	1	12
48.83	2	11
48.67	3	10
48.50	62	
48.33	4	9
48.17	5	8
48.0	6	7

St

St

India

Columbia

144

$\frac{3}{27}$ } Davis
 $\frac{05}{85}$ } Brooks
 Shaw

POSTED

75

Curb Grades for Lots 4-596 Block 55
Middletown

Various owners

Brown & Knutler (conts)

Permit # 2223

45.26	51.23	51.33	51.33	51.33
<u>6.07</u>	<u>07</u>	<u>47.17</u>	<u>47.33</u>	<u>47.50</u>
51.33	4.33 ✓	4.16 ✓	4.00 ✓	3.83

5 Stakes

45.26	4.17 ✓
<u>5.91</u>	
51.17	3.67 ✓

Chk $\frac{4}{27}$ } Davis
 $\frac{05}{85}$ } Brooks
 O.K.

Certificate No 2445, 2446

	144	
48.0		
47.83	1	12
47.67	2	11
47.50	3	16
47.33	4	9
47.17	5	8
47.01	6	7

55

Hawthorn

India

24465

24465

Columbia

$\frac{4}{1}$ { Davis
 $\frac{1}{1}$ { Brooks
 $\frac{15}{1}$ { Shaw

POSTED

76

Cont Gradis for Lot 12 block 26
 Middletown

City owner
 Kelly (cont.)

Order from B.R.W.

38.97	47.91	47.91	47.91
8.94	41.5	43.75	47.91
47.91	6.471	4.16	1.911

$\frac{4}{5}$ staples

46.0	50.34
4.34	4.5
50.34	53.4

38.97	47.42	47.42
8.45	4.5	41.5
47.42	1.42	5.9

Chr $\frac{4}{27}$ { Davis
 $\frac{15}{1}$ { Brooks
 O.K.

Cedar

37.0	39.25	41.50	43.75	46.00
	1		12	45.0
	2		11	44.0
	3		10	43.0
	4	26	9	42.0
	5		8	41.0
	6		7	40.0

India

Columbia

Beech

4/11/15 { Hutchison
 Scripps
 Evans

* 2242

Curt graded for Lots 2-3, Blk 43
 Middletown Add

Various Owners (owners)
 Joe Kelley (Cont)

2.79	47.25	46.83	46.42
49.18	47	5.34	5.75
52.17			

1. Stake

1.60	4.31
50.78	

chk $\frac{4}{5}$ } Dams
 $\frac{2}{5}$ } Brooks
 Covered

Certificates No 2448-2449

POSTED

77

Grape

46.00			
46.42	1	12	
46.83	2448 2	11	
47.25	2449 5	10	
	4	9	
	5	8	
48.50	6	7	

India

Columbia

Fir

#2232

Curb grade for lot 8-B, 27
 Be. Middletown Ad.
 H. J. Kennick (owner)
 Jos Kelly (Cont)

Curb + walk in in 4/1/05
 O.K. ⁴/₁₀ Davis
 ¹⁵/₀₅ Brooks

Certificate No root

Cedar

1	12	35.00
2	11	
3	10	
4	9	
5	8	
6	7	30.5

Pine

India

Beech


#2200

Curt grades for Lot C
 B 29, New Town Road

Brown + Bonthers (cont)

Curt + Walk is in + chucks
 Hutchison 4/11/05

Certificate No 2411



$\frac{4}{14}$ } Hutchison
 Evans
 $\frac{10}{05}$ } Scripps

POSTED

80

* 1167

Curt grades for Lot. 10 B 3

Cleveland Heights Ad. # 2233

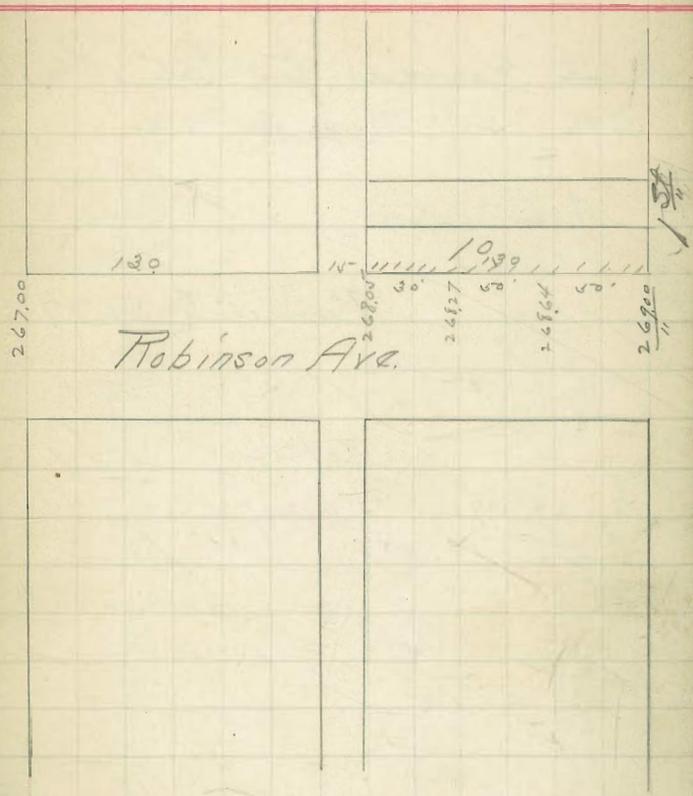
J. C. Pierce (owner)
 Stadler (Cont)

$\frac{275.34}{1.46}$
 $\frac{276.80}{5.84}$ H.I.
 $\frac{270.96}{2.41}$ B.M. S.W. Cor 1st & Ratic, Hyd No. 2
 $\frac{273.87}{6.85}$ H.I. $\frac{269.00}{2.87}$ $\frac{6864}{4.73}$ $\frac{6827}{5.10}$
 $\frac{6.85}{9.32}$

5 Stakes.

$\frac{6}{14}$ } Adams
 $\frac{05}{05}$ } Brooks

Front Altd.



$\frac{4}{200}$ } Davis
 $\frac{0.5}{}$ } Brooks
 $\frac{0.5}{}$ } Screws

POSTED

81

curb Grades for Lots 11^{and 12}
 BK 42 Middletown

H. M. Stanton Owner
 J. P. Over Contractor

Permit No 2277

49.18	51.23	51.23	51.23
<u>2.05</u>	<u>44.83</u>	<u>44.42</u>	<u>46</u>
47.23	6.40	6.81	7.23
<u>44.74</u>			
6.49			

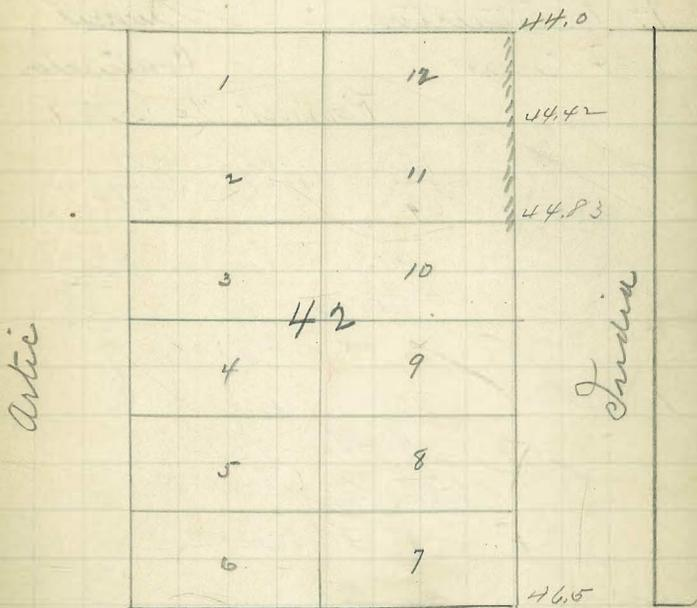
2 stakes

44.74	6.35	44.83
<u>5.61</u>	<u>44.42</u>	<u>5.52</u>
50.35	5.73	

Chk $\frac{6}{2}$ } Davis
 $\frac{2}{25}$ } Brooks

O.K.

Shape



Certificate No 2053

4 Davis
 26 Brooks
 55 Siwan

POSTED

88

Lamb Grades for Lots 5 and 6
 BK 50 Middletown

Hawthorn

H. M. Stanton *Owner*
 J. F. Omer *Contractor*
 Permit No 2278

47.0

~~44.74~~ 45.26 49.88 49.88 49.88
~~5.00~~ 4.62 46.67 46.67 46.67
 4 49.88 3.21 3.88 3.72 ✓
 44.74
 3.16

19.81
 46.33
 3.55 ✓

46.83

46.67

Index
 41.50
 46.33

3 staples
 450.35
 46.0 46.33
 4.35 4.02

chk 1/2 Davis
 1/5 Brooks
 OK

46.14

46.0

Grape

Certificate No 1554

Columbian

1	12
2	11
3	10
4	9
5	8
6	7

$\frac{4}{26}$ } Davis
 Brooks
 $\frac{05}{}$ }

POSTED POSTED

83

curb grades for Lots 11-
 BK No 30 Middletown

Dr J. P Escher Owner
 J P. Christensen Contractor
 Permit No 2279

$\frac{42.62}{4.98}$ $\frac{47.6}{41.25}$ 7.6 ✓
 $\frac{47.60}{6.37}$ ✓

Stake in chkl ok.

$\frac{42.62}{3.75}$ $\frac{41.25}{5.12}$ $\frac{40.0}{6.37}$
 46.37

Chk $\frac{6}{2}$ } Davis
 $\frac{05}{}$ } Brooks

not graded bet walls & property

Certificate No 1555

Date

			42.15
1	12		41.25
2	11		40.0
3	10		39.75
4	9	30	37.50
5	8		36.25
6	7		35.0

Furline

Cedar

5 } Davis
 11 } Brooks
 15 } Shaw

Cont Graded for Lot "6"
 BK 222 Horton

J. G. Doane Owner
 C. A. Nagle Contractor

Permit No 2308

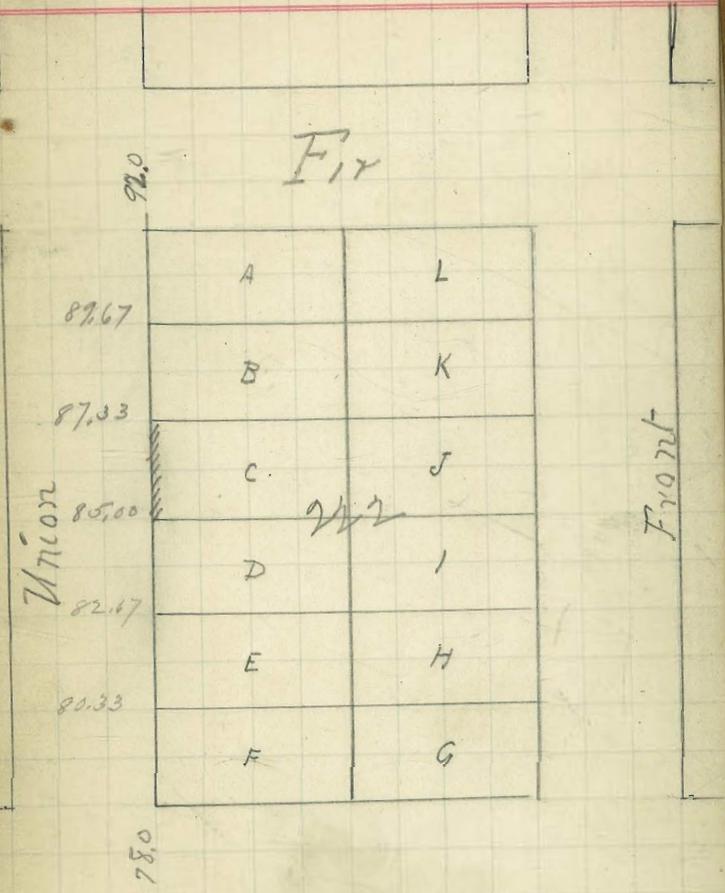
78.22
 9.11 85.00
 87.33 21.35
 85.00 22.67
 3.93 6.26
 87.33 1.68
 88.93
 1 stake

88.45
 87.33 Chk 6/6 } Davis
 1.12 15 } Brooks
 OK

Certificate No 2573

POSTED

84



FIR

Union

Front

ELM

